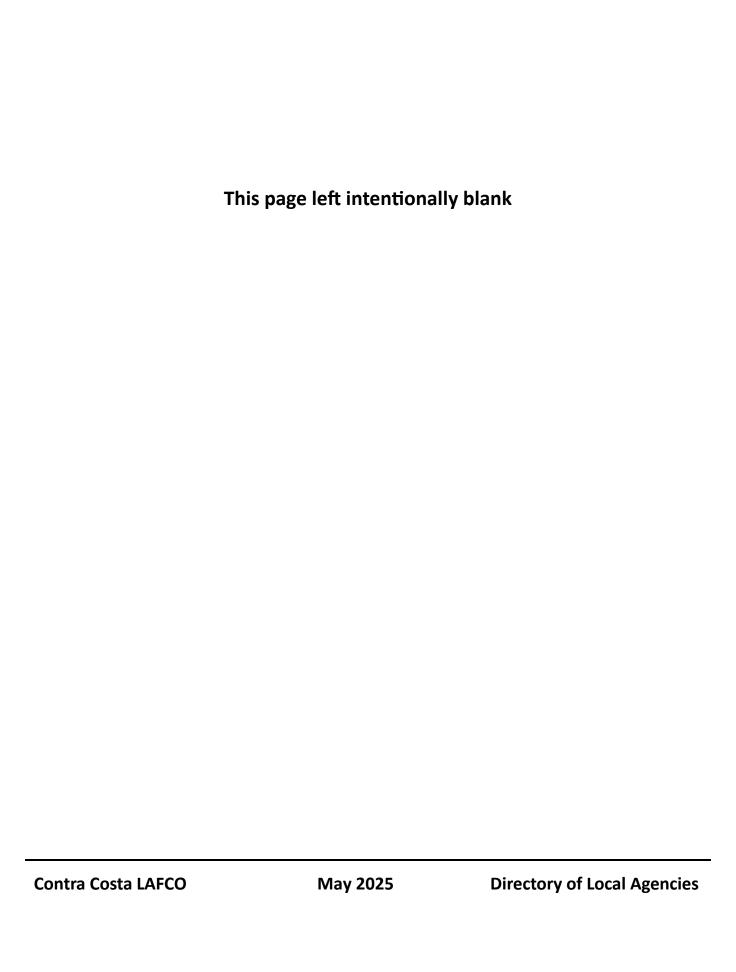
# Section 14: Sanitary Districts



#### BYRON SANITARY DISTRICT

(Sanitary District Act of 1923, Health and Safety Code §6400 et seq.)

<u>Location of office and mailing address</u> 7995 Bruns Road

Byron, CA 94514

 Telephone numbers
 (925) 634-3613

 FAX number
 (209) 835-2869

Web page

E-mail address <u>byronsanitarydistrict@bbid.org</u>

#### **BOARD OF DIRECTORS**

Five members elected at large for four-year terms

Meetings: Monthly on the 3rd Tuesday

District Board Members	Began serving	Expiration of term
Bobby Byer, Vice President	2021	11/2026
Danny Hamby, President	2005	11/2026
Patricia Bristow	2021	11/2024
Brian Neri	2012	11/2024
Michael Nisen	1988	11/2024

**STAFF** 

Edwin Pattison General Manager
Curtis Kidder Legal Counsel

#### **INFORMATION**

Year Formed: 1948

Area Served: Byron community

<u>Population Served</u>: 800 per CCC DCD

Registered Voters: 346

Size: Approximately 0.53 square miles

Services provided: Sewage treatment, collection and disposal for Byron

Byron Sanitary District Boundary and SOI **Byron Hwy** County Urban Limit Line **Parcels Byron Sanitary District** Hoffman-Ln-Bixler-Rd Byron Sanitary District SOI Byer-Rd Hannum Dr Byron Tract Byron Solara Ct Coletas Way Holway Dr **Camino Diablo** Camino Diablo 1st St By LAFCO action on 6/11/2014, **BSD** boundary and SOI were approved This map or dataset was created by the Contra Costa County Department of Conservation and Development with data from the Contra Costa County GIS Program. Some base data, primarily City Limits, is derived from the CA State Board of Equalization's Feet Map created 06/23/2014

by Contra Costa County Department of Conservation and Development, GIS Group 30 Muir Road, Martinez, CA 94553 37:59:41.791N 122:07:03.756W

tax rate areas. While obligated to use this data the County assumes no responsibility for its accuracy. This map contains copyrighted information and may not be altered. It may be reproduced in its current state if the source is cited. Users of this map agree to read and accept the County of Contra Costa disclaimer of liability for geographic information.





# CENTRAL CONTRA COSTA SANITARY DISTRICT

(Sanitary District Act of 1923, Health and Safety Code §6400 et seq.)

Location of office and mailing address5019 Imhoff PlaceMartinez, CA 94553Telephone numbers(925) 228-9500FAX number(925) 676-7211Web pagewww.centralsan.orgE-mail addresskyoung@centralsan.org

#### **BOARD OF DIRECTORS**

Five members elected by District

Meetings: 1<sup>st</sup> and 3<sup>rd</sup> Thursdays of each month at 2:30 p.m.

<u>District Board Members</u>	Began serving	Expiration of term
Barbara Hockett, President	2020	2024
Mariah Lauritzen, Pres Pro Tem	2020	2024
Michael R. McGill, Div 2	2006	2026
Tad Pilecki	2012	2024
Vacant, Div 3		2026

#### **STAFF**

Roger S. Bailey General Manager
Katie Young Secretary of the District
Kenton L. Alm Legal Counsel

## **INFORMATION**

Year Formed: 1946

Area Served: Central Contra Costa County

Population Served: 365,218 per CCC DCD

Registered Voters: 247,301

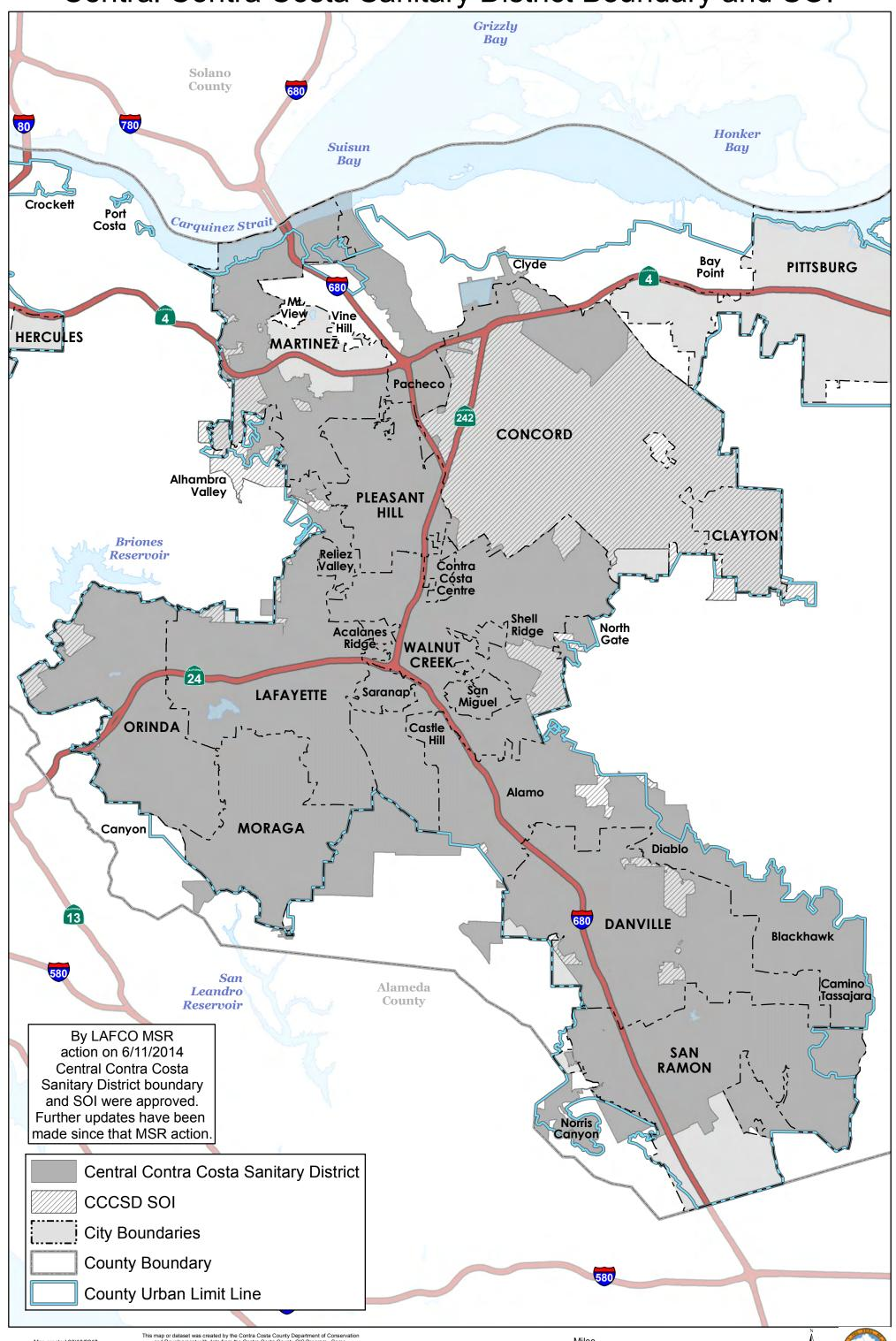
Size: 144 square miles

Services provided: Wastewater collection and treatment, recycled water for

landscape use, pollution prevention, permanent household

hazardous waste collection facility

# Central Contra Costa Sanitary District Boundary and SOI





# County Sanitation District

# COUNTY SANITATION DISTRICT 6 (Martinez Area, Alhambra Valley)

(County Sanitation District Act, Health & Safety Code)

<u>Location of office and mailing address</u>

City of Martinez

525 Henrietta Street

Martinez CA 94553

<u>Telephone numbers</u> (925) 372-3500 <u>FAX number</u> (925) 229-5012

Web pagewww.cityofmartinez.orgE-mail addresscityclerk@cityofmartinez.org

#### **BOARD OF DIRECTORS**

The City of Martinez City Council is the governing board

Meetings: 1<sup>st</sup> and 3<sup>rd</sup> Wednesdays 7:00 PM, City Council Chamber, 525 Henrietta Street

#### **STAFF**

Michael Chandler General Manager
Kat Galileo Deputy City Clerk
Terri Highsmith Legal Counsel

#### **INFORMATION**

<u>Year formed</u>: 1992 as a County Sanitation District

Area Served: Stonehurst Subdivision

<u>Population Served</u>: 5,778 per CCC DCD

Registered Voters: 107


Size: Approximately 0.36 square miles

<u>Services provided</u>: Sewage collection, treatment and disposal for Stonehurst

Subdivision, Alhambra Valley area

County Sanitation District No. 6 (Alhambra Valley) and Zero SOI By LAFCO action on 06/11/2014, CSD No. 6 boundary and Zero SOI Summerhill Ln Jiew Ct were approved Stone Tone Valley Ct **MARTINEZ** Alhambra Valley Rd Stonehurst Dr Deer Creek Dr County Sanitation No. 6 Alhambra Cross Creek D Valley ! City Boundaries Alhambra Valley Rd **Parcels** Alhambra Creek Rd County Urban Limit Line

Map created 06/23/2014 by Contra Costa County Department of Conservation and Development, GIS Group 30 Muir Road, Martinez, CA 94553 37:59:41.791N 122:07:03.756W This map or dataset was created by the Contra Costa County Department of Conservation and Development with data from the Contra Costa County GIS Program. Some base data, primarily City Limits, is derived from the CA State Board of Equalization's tax rate areas. While obligated to use this data the County assumes no responsibility for its accuracy. This map contains copyrighted information and may not be altered. It may be reproduced in its current state if the source is cited. Users of this map agree to read and accept the County of Contra Costa disclaimer of liability for geographic information.





#### DELTA DIABLO

(a California Special District) (County Sanitation District Act, Health and Safety Code §4700 et seq.)

<u>Location of office and mailing address</u> 2500 Pittsburg-Antioch Highway

Antioch CA 94509

Telephone numbers(925) 756-1900FAX number(925) 756-1961Web pagewww.deltadiablo.orgE-mail addresscecelian@deltadiablo.org

#### **BOARD OF DIRECTORS**

The Board consists of appointees of the City of Antioch and the City of Pittsburg and the County Supervisor, District 5 (Bay Point)

Meetings: 2<sup>nd</sup> Wednesday of each month, 4:30 PM

<u>District Board Members</u>	Began serving	Expiration of term
Shanelle Scales-Preston, Contra Costa County	2025	N/A
Juan Antonio Banales, City of Pittsburg	2017	N/A
Monica Wilson, City of Antioch	2021	N/A

# **STAFF**

Vince De Lange General Manager

Thanh Vo Engineering Services Director

Cecelia Nichols-Fritzler Office Manager/Secretary to the Board

Stephen Siptroth, Contra Costa County Counsel

Legal Counsel

#### **INFORMATION**

<u>Year Formed</u>: 1955 (originally County Sanitation District 7A)

Area Served: City of Antioch, City of Pittsburg, and unincorporated

community of Bay Point

Population Served: 201,000 per CCC Dept. of Conservation & Development

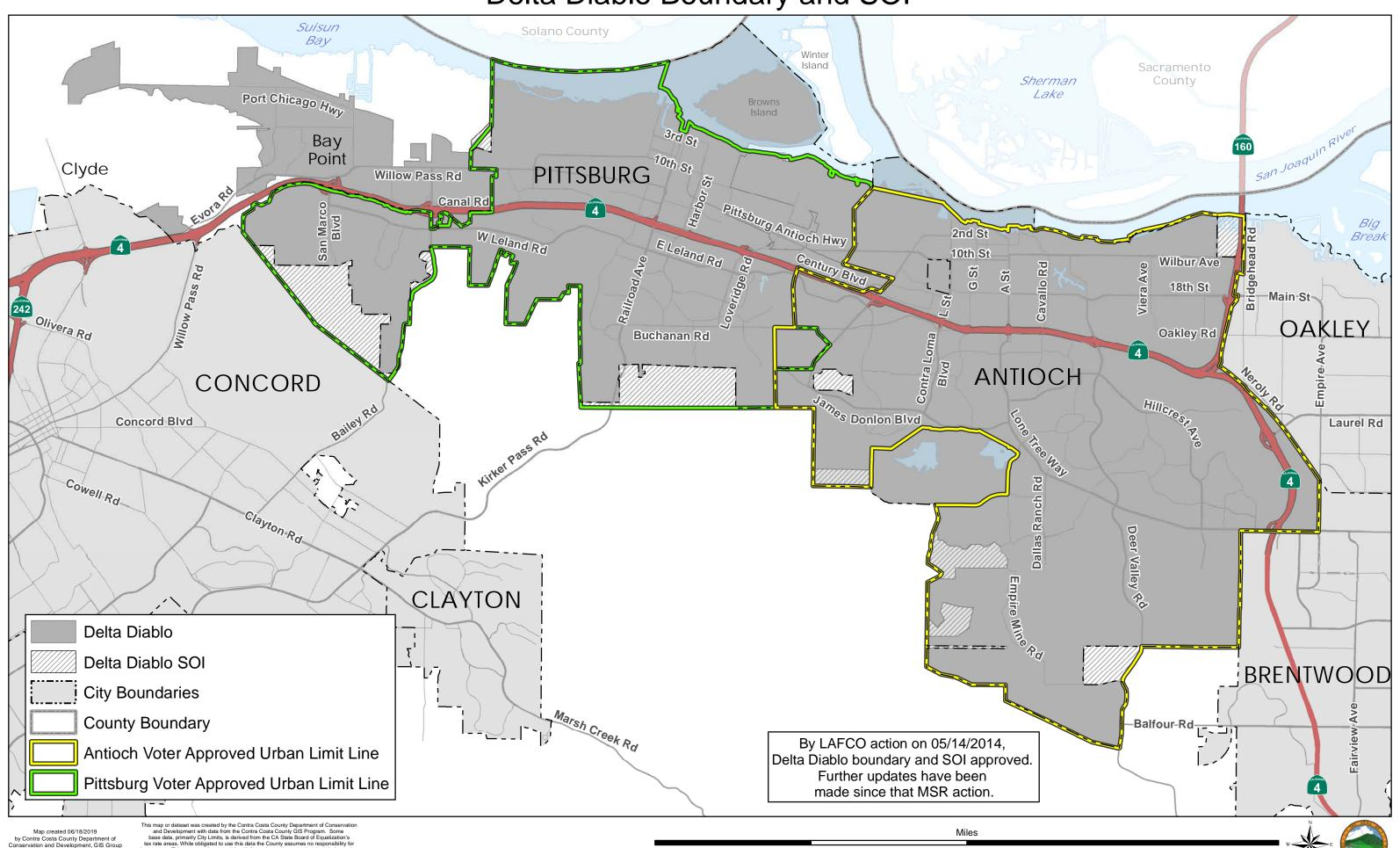
Size: 53.1± square miles

<u>Services provided</u>: Water resource recovery services including secondary

treatment of wastewater, recycled water production and distribution, pollution prevention, energy recovery, beneficial reuse of biosolids, street sweeping, and household hazardous

waste collection

# Delta Diablo Boundary and SOI



30 Muir Road, Martinez, CA 94553

This map or dataset was created by the Contra Costa County Department of Conservatio and Development with data from the Contra Costa County GIS Program. Some base data, primarily City Limits, is derived from the CA State Board of Equalization's tax rate areas. While obligated to use this data the County assumes no responsibility for ts accuracy. This map contains copyrighted information and may not be altered. It may b reproduced in its current state if the source is cited. Users of this map agree to read and accept the County of Contra Costa disclaimer of liability for geographic information.





# IRONHOUSE SANITARY DISTRICT

(Sanitary District Act of 1923, Health and Safety Code §6400 et seq.)

<u>Location of office</u> 450 Walnut Meadows Drive, Oakley

<u>Mailing address</u> PO Box 1105

Oakley CA 94561

<u>Telephone numbers</u> (925) 625-2279 <u>FAX number</u> (925) 625-0169

Web page www.ironhousesanitarydistrict.com

E-mail address goff@isd.us.com

ironhousesd@isd.us.com

#### **BOARD OF DIRECTORS**

Five members elected at large for four-year terms

Meetings: 3<sup>rd</sup> Tuesday of each month: 6:30 PM; 450 Walnut Meadows Drive, Oakley

<u>District Board Members</u>	Began serving	Expiration of term
Dawn Morrow , Director	2016	2026
Chris Lauritzen, Director	2004	2028
Susan Morgan, President	2014	2028
Peter Zirkle, Director	2016	2026
Angela Lowrey, Vice President	2020	2026

#### **STAFF**

Lisa Malek-Zadeh General Manager

Tyson Zimmerman Assistant General Manager

Cecilia Goff District Secretary/Office Administrator

Burke, Williams and Sorensen, LLP Legal Counsel

#### **INFORMATION**

<u>Date of Formation</u>: 1945

Area Served: City of Oakley and Bethel Island

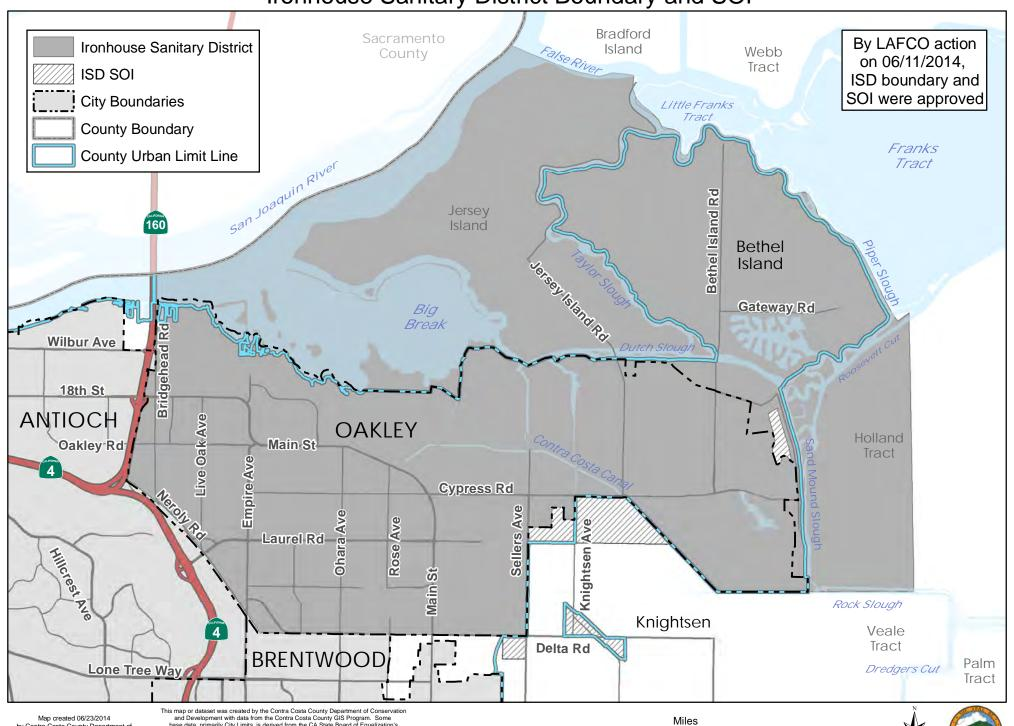
<u>Population Served</u>: 46,391 per CCC DCD

Registered Voters: 28,260

Size: 36± square miles

<u>Services provided</u>: Collection, treatment and disposal of wastewater

Ironhouse Sanitary District Boundary and SOI



Map created 06/23/2014 by Contra Costa County Department of Conservation and Development, GIS Group 30 Muir Road, Martinez, CA 94553 37:59:41.791N 122:07:03.756W This map or dataset was created by the Contra Costa County Department of Conservation and Development with data from the Contra Costa County GIS Program. Some base data, primarily City Limits, is derived from the CA State Board of Equalization's tax rate areas. Withele obligated to use this data the County assumes no responsibility for its accuracy. This map contains copyrighted information and may not be altered. It may be reproduced in its current state if the source is cited. Users of this map agree to read and accept the County of Contra Costa disclaimer of liability for geographic information.





2

#### MT. VIEW SANITARY DISTRICT

(Sanitary District Act of 1923, Health and Safety Code §6400 et seq.)

<u>Location of office</u> 3800 Arthur Road, Martinez CA

Mailing addressMartinez CA 94553Telephone numbers(925) 228-5635 ext. 10

FAX number (925) 228-7585
Web page www.mvsd.org
E-mail address info@mvsd.org

#### **BOARD OF DIRECTORS**

Five members elected at large for four-year terms

Meetings: 2<sup>nd</sup> Thursday of each month

District Board Members	Began serving	Expiration of term
Gregory T. Pika, President, Director Area 2	2022	2026
Jared Ruddell, Vice President, District Area 1	2024	2028
Julia Halsne, Member, District Area 3	2024	2028
Brian A. Danley, Member, District Area 4	2024	2028
Marjan Javadi, Member, District Area 5	2024	2028

# **STAFF**

Lilia Corona General Manager

Denise Gray CFO/Administrative Services Manager

Stacey Ambrose Deputy General Manager

Chris Elliott District Engineer
Scott Biocic Operations Manager

#### **INFORMATION**

Year Formed: 1923

Area Served: A portion of the City of Martinez and the unincorporated area

adjacent to the City of Martinez

<u>Population Served</u>: 22,795 per CCC DCD

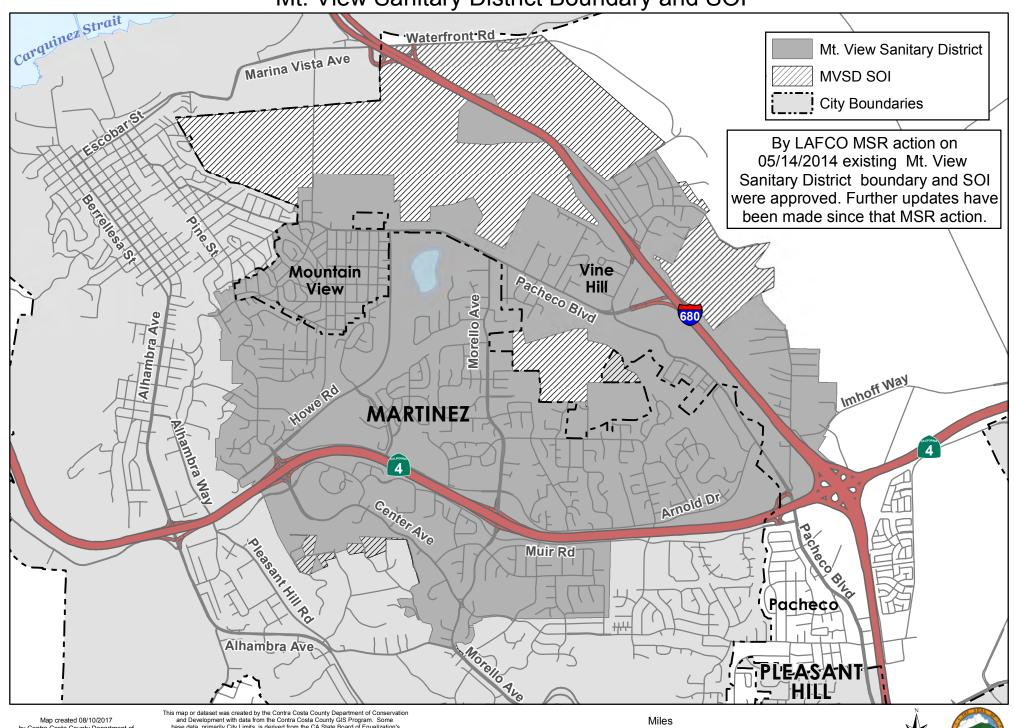
Registered Voters: 14,660

Size: 4.71 square miles

<u>Services provided</u>: Collection, treatment and disposal of wastewater; solid waste

franchiser

Mt. View Sanitary District Boundary and SOI



0.5

by Contra Costa County Department of Conservation and Development, GIS Group 30 Muir Road, Martinez, CA 94553 37:59:41.791N 122:07:03.756W

and Development with data from the Contra Costa County GIS Program. Some base data, primarily City Limits, is derived from the CA State Board of Equalization's tax rate areas. While obligated to use this data the County assumes no responsibility for its accuracy. This map contains copyrighted information and may not be altered. It may be reproduced in its current state if the source is cited. Users of this map agree to read and accept the County of Contra Costa disclaimer of liability for geographic information.



#### RODEO SANITARY DISTRICT

(Sanitary District Act of 1923, Health and Safety Code §6400 et seq.)

Location of office and mailing address 800 San Pablo Avenue

> Rodeo CA 94572 (510) 799-2970

Telephone numbers Web page www.rodeosan.org E-mail address bealls@rodeosan.org

#### **BOARD OF DIRECTORS**

Five members elected at large for four-year terms

2<sup>nd</sup> Tuesday of each month, 6:00 p.m., 400 Parker Avenue, Rodeo Meetings:

<u>District Board Members</u>	Began serving	Expiration of term
Janet Callaghan, President	2024	2028
Maureen Brennan, Director, Vice President	2022	2026
Angela Noble, Director	2022	2026
Tara Shaia, Director, Secretary	2024	2028
Robert Russey, Director	2024	2028

#### **STAFF**

Steven S. Beall, P.E. District Manager Nancy Lefebvre District Administrator Martin de Los Angeles Legal Counsel Jeff Greer Operations Manager

## **INFORMATION**

Year Formed: 1914

Area Served: Unincorporated communities of Rodeo and Tormey

Population Served: 9,453 per CCC DCD

Registered Voters: 5,241

Size: 1.65 square miles (approx. 25 miles sewer pipe)

Services provided: Wastewater collection, treatment and disposal; contracts

solid waste collection to Richmond Sanitary Service (Rodeo


only)

Rodeo Sanitary District Boundary and SOI By LAFCO action on 05/14/2014, Carquinez Strait Rodeo Sanitary District existing boundary and SOI were approved. Crockett San-Pablo Ave San Pablo Cummings-Skwy Bay Parker Ave Parker Av 80 Rodeo **HERCULES** Rodeo Sanitary District **RSD SOI** Willow Ave Bayberry Ave

Map created 06/25/2014 by Contra Costa County Department of Conservation and Development, GIS Group 30 Muir Road, Martinez, CA 94553 37:59:41.791N 122:07:03.756W

San Pablo Ave

This map or dataset was created by the Contra Costa County Department of Conservation and Development with data from the Contra Costa County GIS Program. Some base data, primarily City Limits, is derived from the CA State Board of Equalization's tax rate areas. While obligated to use this data the County assumes no responsibility for its accuracy. This map contains copyrighted information and may not be altered. It may be reproduced in its current state if the source is cited. Users of this map agree to read and accept the County of Contra Costa disclaimer of liability for geographic information.





City Boundaries

#### STEGE SANITARY DISTRICT

(Health and Safety Code §2200 et seq.)

Location of office and mailing address7500 Schmidt LaneEl Cerrito CA 94530Telephone numbers(510) 524-4667FAX number(510) 524-4697

Web pagewww.stegesan.orgE-mail addressstaff@stegesan.org

#### **BOARD OF DIRECTORS**

Five members elected at large for four-year terms

Meetings: Generally 2<sup>nd</sup> and 4<sup>th</sup> Thursdays of each month; 7:00 PM

District Board Members	Began serving	Expiration of term
Beatrice O'Keefe, President	2018	N/A
Tessa Beach, Vice President	2022	2026
Juliet Christian-Smith	2018	2026
Paul Gilbert-Snyder	2011	N/A
Dwight Merrill	1987	2026

#### **STAFF**

Lani Good, P.E. General Manager
Paul Soo Senior Engineer

Kary Richardson Administrative Supervisor

Kristopher Kokotaylo Legal Counsel

#### **INFORMATION**

Year Formed: 1913

Area Served: El Cerrito, Kensington, Richmond Annex

<u>Population Served</u>: 38,270 per CCC DCD

Registered Voters: 25,317

Size:  $5.65\pm$  square miles  $(150\pm$  miles of sewer pipes)

Services provided: Wastewater collection

Stege Sanitary District Boundary and Coterminous SOI San Pablo East Richmond Heights Reservoir St **Barrett Ave RICHMOND Cutting Blvd** Potrero Ave **EL CERRITO** RICHMOND MoeserLn Richmond Kensington Inner Harbor Route Stege Sanitary District Blvc By LAFCO action City Boundaries on 05/14/2014, SSD boundary **County Boundary BERKELEY** and coterminous SOI Alameda **ALBANY** 80 County Urban Limit Line County were approved This map or dataset was created by the Contra Costa County Department of Conservation Miles

Map created 06/25/2014 by Contra Costa County Department of Conservation and Development, GIS Group 30 Muir Road, Martinez, CA 94553 37:59:41.791N 122:07:03.756W This map or dataset was created by the Contra Costa County Department of Conservation and Development with data from the Contra Costa County GIS Program. Some base data, primarily City Limits, is derived from the CA State Board of Equalization's tax rate areas. While obligated to use this data the County assumes no responsibility for its accuracy. This map contains copyrighted information and may not be altered. It may be reproduced in its current state if the source is cited. Users of this map agree to read and accept the County of Contra Costa disclaimer of liability for geographic information.





#### WEST COUNTY WASTEWATER DISTRICT

(Sanitary District Act of 1923, Health and Safety Code §6400 et seq.)

<u>Location of office and mailing address</u> 2910 Hilltop Drive

Richmond, CA 94806

Telephone numbers (510) 222-6700 Web page www.wcwd.org

E-mail address RJohnson@wcwd.org

#### **BOARD OF DIRECTORS**

Five members elected by Division for four-year terms

Meetings: 1<sup>st</sup> and 3<sup>rd</sup> Wednesdays of each month starting at 6:00 PM

<u>District Board Members</u>	Began serving	Expiration of term
Arto Rinteela, Div 1, President	2022	2026
Cheryl Sudduth, Div 5, Vice President	2018	2026
David Alvarado, Div 3, Director	2016	2026
Harry Wiener, Div 4, Director	2016	2028
Annie M. King-Meredith, Div 2	2016	2028

#### **STAFF**

Andrew Clough	General Manager
Aaron Winer	Water Quality Director
Justin Lovell	Deputy General Manager
Michael Savannah	Deputy General Manager
Robyn Johnson	Secretary General Counsel

#### **INFORMATION**

Year Formed: 1921

Area Served: Cities of San Pablo, Part of Richmond and Pinole, and

unincorporated areas of Contra Costa County

Population Served: 103,214 per CCC DCD

Registered Voters: 51,278

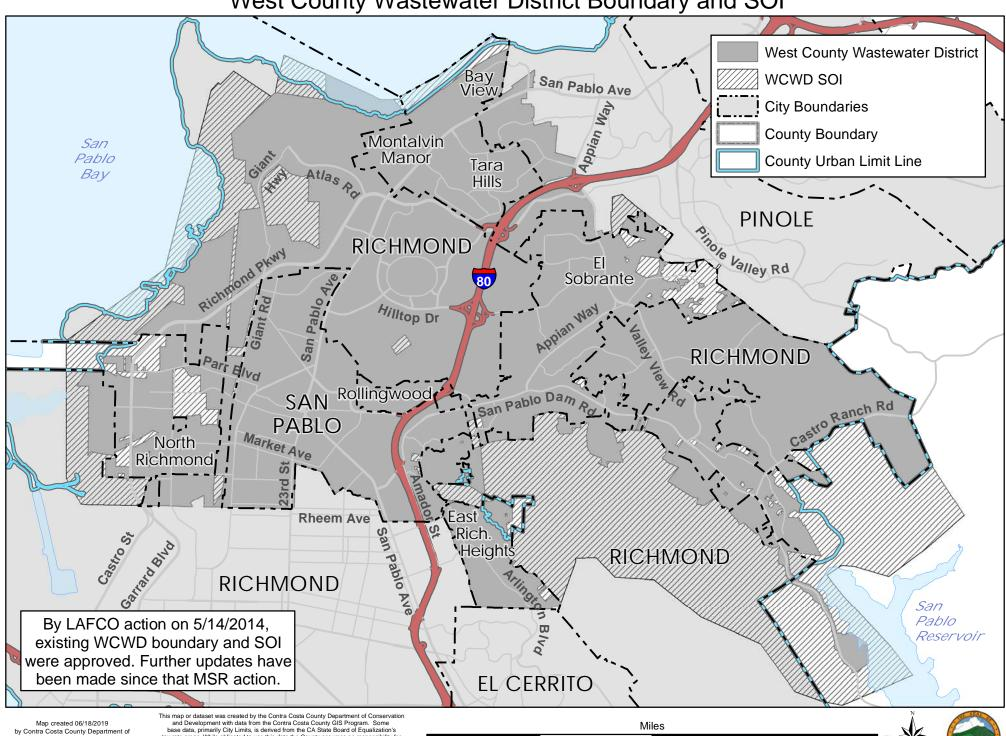
Size:  $16.9\pm$  square miles

Services provided: Sewage collection, treatment and disposal; joint powers

authority with City of Richmond Municipal Sanitary Sewer District to construct and maintain effluent and sludge disposal facilities; contract services to neighboring

communities

West County Wastewater District Boundary and SOI



Conservation and Development, GIS Group 30 Muir Road, Martinez, CA 94553 37:59:41.791N 122:07:03.756W

tax rate areas. While obligated to use this data the County assumes no responsibility for its accuracy. This map contains copyrighted information and may not be altered. It may be reproduced in its current state if the source is cited. Users of this map agree to read and accept the County of Contra Costa disclaimer of liability for geographic information



