Section 11: Reclamation Districts

Contra Costa LAFCO

May 2025

Directory of Local Agencies

County Services Areas

RECLAMATION DISTRICT 799 (Hotchkiss Tract)

(Special Act of California Legislature, Statutes 1911:342, California Water Code §50300 et seq.)

Location of office

Mailing address

<u>Telephone numbers</u> <u>FAX number</u> <u>Web page</u> <u>E-mail address</u> 6325 Bethel Island Rd. Bethel Island, CA 94511 PO Box 353 Bethel Island, CA 94511 (925) 684-2398 (925) 684-2399 info@rd799.com dholder@rd799.com

BOARD OF DIRECTORS

Five members elected for four-year terms

Meetings: Last Thursday of each month; 6:00 PM

District Board Members

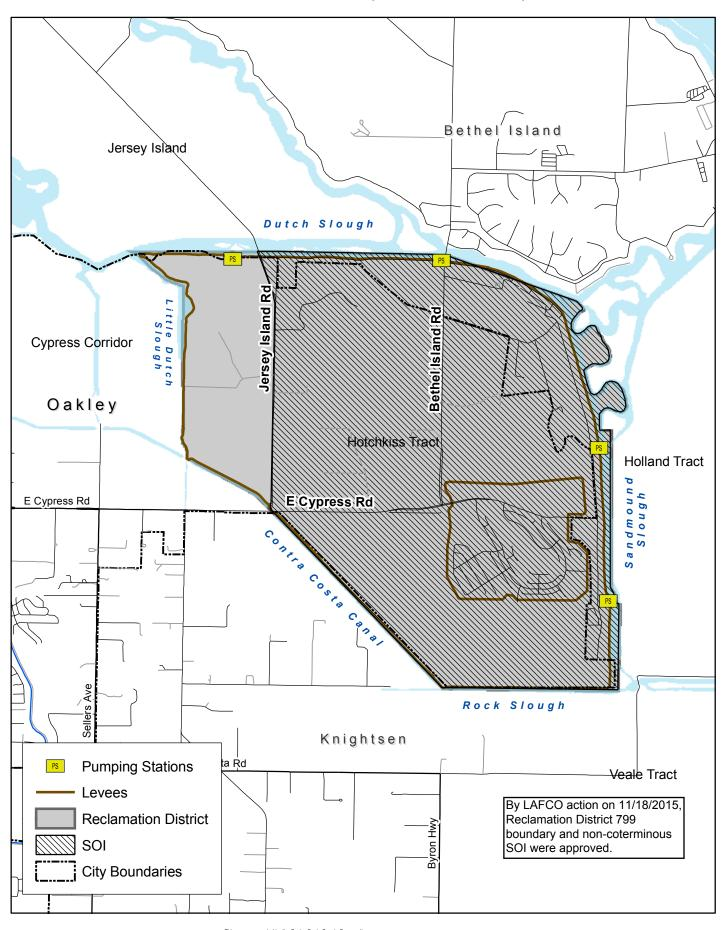
Walter Pierce Jim Price, Vice President Dave Senior President Chris Mazotti Matt Lipary Began servingExpiration of term10/201611/202511/201411/20255/20235/20271/20241/20282/20242/2028

STAFF

Mike Alvarez Dina Holder Barbara Brenner (White Brenner) District Manager District Secretary Legal Counsel

Year Formed:	1911
<u>Area Served</u> :	Oakley
Population Served:	3,335 (CCC DCD)
<u>Size</u> : <u>Services provided</u>	Approximately 4.94+ square miles Maintenance and operation of levees and related drainage facilities

Reclamation District No. 799 (Hotchkiss Tract) and SOI



Map created 12/12/2009 by Contra Costa County Community Development, GIS Group 651 Pine Street, 4th Filcor North Wing, Martinez, CA 94553-0095 37:59:48.455N 122:06:35.384W Inis map was created by the Contra Costa County Communy evidence of the partment with data from the Contra Costa County (SE Program) is an expedendence of the partment with data from the Contra Costa County (SE Program) is an expetas. While obligated to use this data the County assumes no responsibility for its accuracy, its map contains copyrighted information and may not be aftered. It may be reproduced its current state if the source is cited. Users of this map agree to read and accept the County of Contra Costa disclaimer of lability for geographic information.

0.25 0.5



RECLAMATION DISTRICT 800 (Byron Tract)

(California Water Code §50300 et seq.)

Location of office

Mailing address

<u>Telephone numbers</u> <u>FAX number</u> <u>Web page</u> E-mail address 1540 Discovery Bay Blvd, Suite A Discovery Bay, CA 94505 PO Box 262 Byron, CA 94514 (925) 634-2351 (925) 634-2089 www.rd800.org sonnet@rd800.org

BOARD OF DIRECTORS

Five members elected at large by landowners for four year terms

Began serving 2005

1999

2019

2012

2015

Meetings: First Thursday at 10:00 am

District Board Members

Robert Lyman, President
David Harris, Secretary
Tim Bubniak
Tom Judge
Frank Morgan

Sonnet Rodrigues Chris Neudeck Ashley Fritze Scott Shapiro District Manager District Engineer District Secretary Legal Counsel

Expiration of term

2025

2028

2025

2028

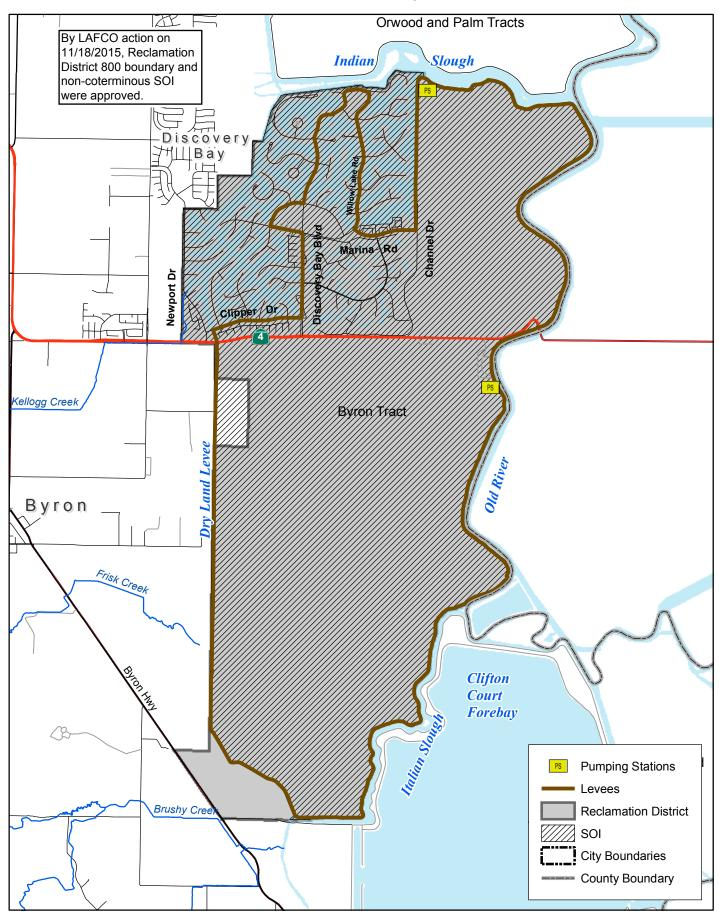
2025

INFORMATION

STAFF

Year Formed:	1909
<u>Area Served</u> :	Byron Tract
Population Served:	6,900 (CCC DCD)
<u>Size</u> :	10.78 <u>+</u> square miles
Services provided:	Flood protection; levee maintenance, drainage, water circulation

Reclamation District No. 800 (Byron Tract) and SOI



Map created 12/18/2009 by Contra Costa County Community Development, GIS Group 651 Pine Street, 4th Floor North Wing, Martinez, CA 94553-0095 37:59:48.455N 122:06:35.384W This map was created by the Contra Costa County Community Development Department with data from the Contra Costa County GIS Program. Some base data, primarily Otj Limits, is derived from the CA Satle board of Equizatiano'is tax rate reas. While oblgated to use this data the County assumes no responsibility for its accuracy. This map contains conyrighted information and may not be aitered. It may be reprodued in its current state if the source is cited. Users of this map agree to read and accept the County of Contra Costa disclaimer of lability to geographic information.

0.25 0.5

RECLAMATION DISTRICT 830 (Jersey Island)

(Special Act of California Legislature, Statutes 1911:342, California Water Code §50300 et seq.)

Location of office Mailing address

Telephone numbers FAX number Web page E-mail address 450 Walnut Meadows Drive, Oakley P.O. Box 1105 Oakley CA 94561 (925) 625-2279 (925) 625-0169 http://www.ironhousesanitarydistrict.com/211/RD-830 Petit@isd.us.com goff@isd.us.com

BOARD OF DIRECTORS

Three members elected at large for four-year terms

Meetings: Third Tuesday of the month, every other month, at 2 p.m.

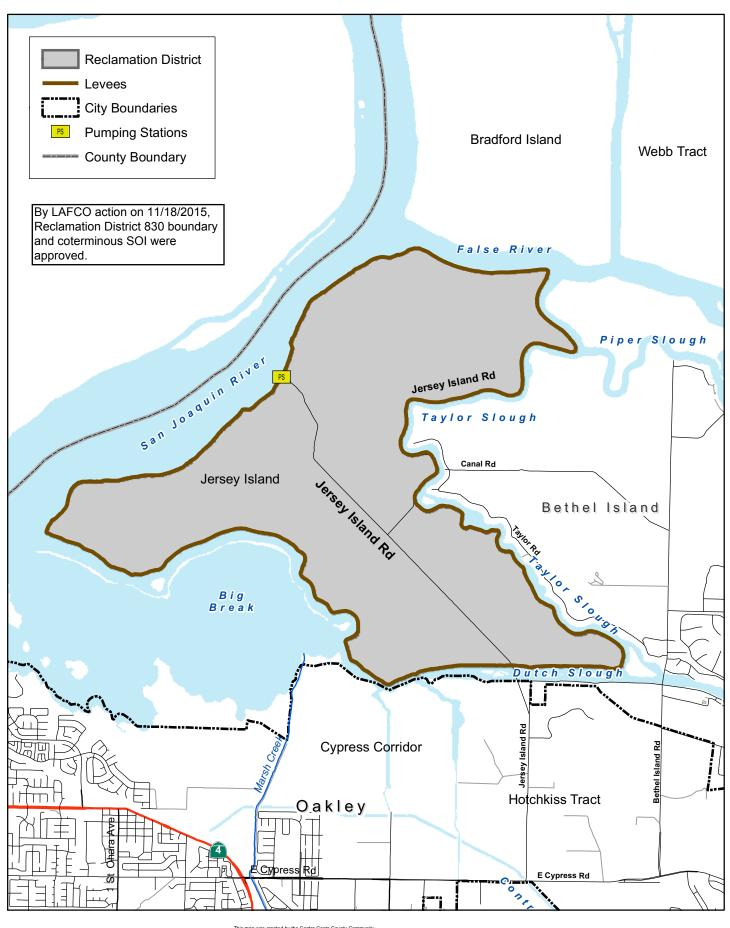
District Board Members	Began serving	Expiration of term
Jean-Marc Petit, President	2024	2027
Domenic Cianfichi, Secretary	2022	2027
Tyson Zimmerman, Treasurer	2017	2025

STAFF

Managed by Ironhouse Sanitary District Staff

Year Formed:	1911
Area Served:	Jersey Island
Population Served:	3 (CCC DCD)
<u>Size</u> :	$5.52 \pm$ square miles
Services provided:	Maintenance of levees and related drainage facilities

RD 830 Boundary and Coterminous SOI



Map created 5/18/2009 by Contra Costa County Community Development, GIS Group 651 Pine Street, 4th Floor North Wing, Martinez, CA 94553-0095 37:59:48.455N 122:06:35.384W This map was created by the Contra Costa County Community Development Department with data from the Conta Costa Courty (6) Forgarn. Some ase data, primarily Cit J Limits, is derived from the CA State Board of Equalization's tax rate lass. While obligated to use this data the Courty assumes no responsibility for its accuracy, his map contains copyrighted information and may not be altered. It may be reproduced in its current state if the source is cited. Users of this map agree to read and accept the County of Contra Costa disclaimer of liability for geographic information.

0.25 0.5

RECLAMATION DISTRICT 2024 (Orwood and Palm Tracts)

(California Water Code §50000 et seq.)

Location of office

Mailing address

<u>Telephone numbers</u> E-mail address 235 East Weber Avenue Stockton CA 95202 PO Box 1461 Stockton CA 95201-1461 (209) 465-5883 ngmplcs@pacbell.net

Began serving 2004

2025

2001

2025

BOARD OF DIRECTORS

Five-member board elected at large by landowners for four-year terms. Board member must be a landowner or legal representative of a landowner within the District.

Meetings: As needed; on call, usually quarterly

District Board Members John R. Jackson Richard Sellers Don Wagenet Frank Savage Vacant

STAFF

Dante John Nomellini, Sr.

General Manager Secretary and Counsel

Expiration of term

2027

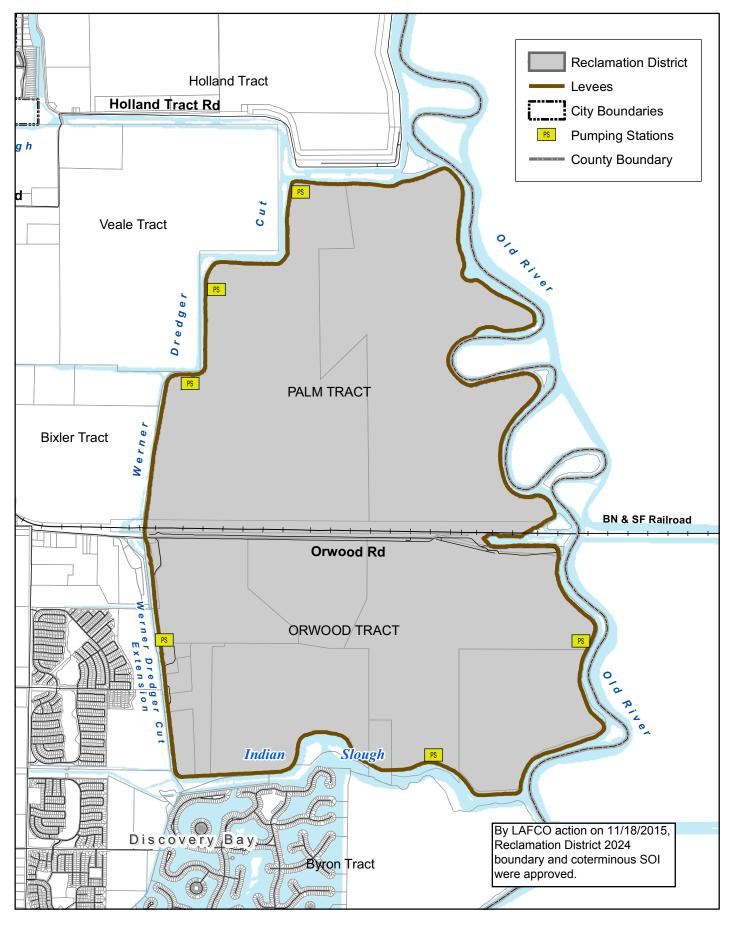
2027

2025

2025

Year Formed:	1918. Consolidated with Reclamation District 2036 in 1995
<u>Area Served</u> :	Orwood and Palm Tracts
Population Served:	18 (CCC DCD) (not including boat residents at Cruiser Haven)
<u>Size</u> :	Approximately $7.71 \pm$ sq. miles
Services provided:	Reclamation including levees, flood control and drainage, and one floodgate used by farmers for irrigation

RD 2024 Boundary and Coterminous SOI



Map created 5/18/2009 by Contra Costa County Community Development, GIS Group 651 Pine Street, 4th Floor North Wing, Martinez, CA 94553-0095 37:59:48.455N 122:06:35.384W This map was created by the Cortra Costa County Community Development Department with data from the Contra Costa Courty GIS Frogram. Some base data, primarly City Limits, is derived from the CA State Board of Equalization's tax rat rates. While obligated for use this data the County assumes no responsibility for its accura: This map contains copyrighted information and may not be altered. It may be reproduced its current state if the source is cited. Users of this map agree to read and accept the County of Contra Costa disclaimer of liability for geographic information.

0.25 0.5



RECLAMATION DISTRICT 2025 (Holland Tract)

(California Water Code §50000 et seq.)

Location of office and mailing address

Telephone numbers

<u>Web page</u> <u>E-mail address</u> 343 East Main Street, Suite#715 Stockton, CA 95202 (209) 943-5551

https://hollandtract.org/ pamforbus@sbcglobal.net

BOARD OF TRUSTEES

Three landowners or legal representatives of landowners elected at large for four-year terms

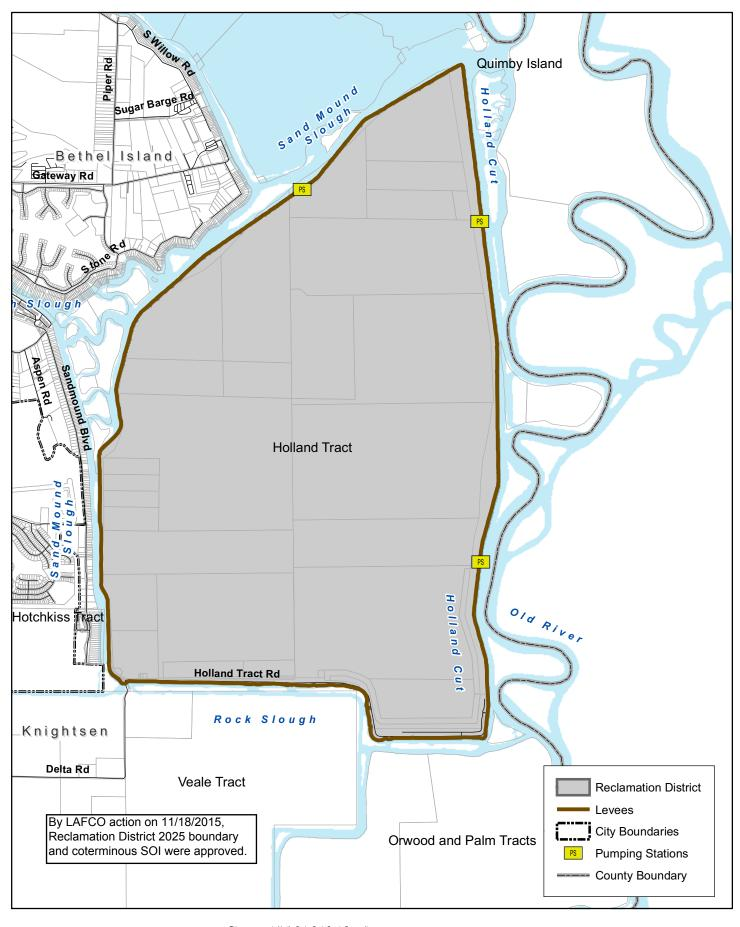
Meetings: Monthly at 11:30 am

District Board Members	Expiration of term
Randall D. Neudeck, Chair	2027
Russell E. Ryan	2025
David Bradshaw	2027

Pamela Forbus Andrew Petrini Nathan Hershey	STAFF	District Secretary /Attorney Superintendent / District Manager District Enginne
	INFORMATION	
Year Formed:	1918	
<u>Area Served</u> :	Holland Tract	

Population Served:30 (CCC DCD)Size:6.67+_sq. miles; 11+_miles of leveesServices provided:Improve and maintain levees; maintain and operate flood
control system including pumps, canals and ditches

RD 2025 Boundary and Coterminous SOI



Map created 5/18/2009 by Contra Costa County Community Development, GIS Group 651 Pine Street, 4th Floor North Wing, Martinez, CA 94553-0095 37:59:48.455N 122:06:35.384W This map was created by the Contra Costa County Community Development Department with data from the Contra Costa County GIS Program. Some asse data, primarily (Ot) Limits, is derived from the CA State Board of Equalization's tax rerease. While obligated to use this data the County assumes no responsibility for its accurant This map contains copyrighted information and may not be altered. It may be reproduced its current state if the source is ched. Users of this map agree to read and accept the County of Contra Costa dictationer of labitity for geographic Information.

0.25 0.5



RECLAMATION DISTRICT 2026 (Webb Tract)

(California Water Code §50000 et seq.)

Location of office and mailing address

<u>Telephone numbers</u> <u>Web page</u> <u>E-mail address</u> 343 East Main Street, Suite #715 Stockton, CA 95202 (209) 943-5551 https://webbtract.org/ pamforbus@sbcglobal.net

BOARD OF DIRECTORS

Three members elected at large for four-year terms

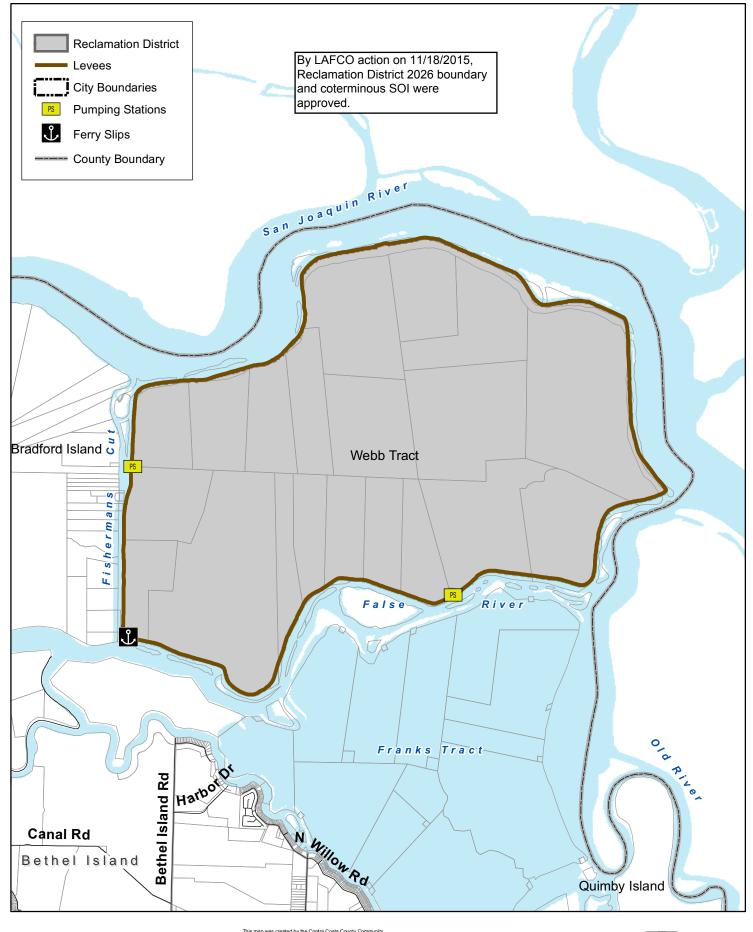
Meetings: Monthly at 12:00 noon

		Expiration of term
District Board Members		
Randall D. Neudeck, Chair		2027
Russell E. Ryan David Bradshaw		2025 2027
David Dradsnaw		2027
Pamela Forbus Andrew Petrini Nathan Hershey	STAFF	Secretary/Attorney District Engineer Superintendent
	INFORMATION	
Year Formed:	1918	
<u>Area Served</u> :	Webb Tract	
Population Served:	1 (CCC DCD)	
<u>Size</u> :	8.58 <u>+</u> sq. miles; 12.9 <u>+</u> n	niles of levees

Services provided:

Improve and maintain levees; maintain and operate flood control system, including pumps, canals and ditches

RD 2026 Boundary and Coterminous SOI



Map created 5/18/2009 by Contra Costa County Community Development, GIS Group 651 Pine Street, 4th Floor North Wing, Martinez, CA 94553-0095 37:59:48.455N 122:06:35.384W This map uses created by the Contra Costa Country Community Development Department with allar from the Conte Costa County (6) Renzam. Some ase data primarily City Limits, is derived from the CA State Board of Equilication's tax rate lease. While obligated to use this data the County assumes no responsibility for its socruzer, his map contains copyrighted information and may not be altered. It may be reproduced in its current shale if the source is circle. Users of this map agree to read and accept the Country of Contra Costa disclaimer of liability for geographic information.

0.25 0.5





RECLAMATION DISTRICT 2059 (Bradford Island)

(California Water Code §50300 et seq.)

Location of office

Mailing address

Telephone numbers

<u>Web page</u> E-mail address 6329 Bethel Island Rd, Suite A Bethel Island, CA P. O. Box 1059 Oakley, CA 94561 (925) 209-5480 (925) 420-5869 https://bradfordisland.com/ bradford2059@gmail.com

BOARD OF TRUSTEES

Five landowners or legal representatives of landowners elected at large for four-year terms

Meetings: First Tuesday of each month at 10:00 am at the Antioch Fairgrounds Antioch Fair Grounds - 1201 W. 10th Street, Antioch

District Board Members	Began serving	Expiration of term
Rob Davies, President	12/2017	11/2025
William Hall	12/2017	11/2025
Kevin Finta	11/2019	11/2023
Smith Cunningham	11/2019	11/2023
Charles Louie	12/2021	11/2025

STAFF

Angelia H. Tant Ronald D. Majares Blake W. Johnson Raquel A. Hatfield District Manager/Secretary Levee Superintendent District Engineer Attorney

INFORMATION

Year Formed:

Area Served:

Size:

1921

Bradford Island

36 (CCC DCD, may increase due to seasonal units)

3.38 sq. miles; 7.4+ miles of levees

Improve and maintain levees; maintain and operate flood control system including pumps, canals and ditches; operate ferry service as part of a Joint Powers Authority

Services provided:

Population Served:

RD 2059 Boundary and Coterminous SOI



Map created 5/18/2009 by Contra Costa County Community Development, GIS Group 651 Pine Street, 4th Floor North Wing, Martinez, CA 94553-0095 37:59:48.455N 122:06:35.384W This map was created by the Contra Costa County Community Development Department with data from the Contra Costa County GIS Program. Some ase data, primarily Otj Limits, is derived from the CA State Board of Equalization's tax ra reas. While obligated to use this data the County assumes no responsibility for its accurac films map contains copyrighted information and may not be altered. It may be reproduced its current state if the source is cited. Users of this map agree to read and accept the County of Contra Costa dicidationer of lability for geographic information.

0 0.125 0.25

0.5



RECLAMATION DISTRICT 2065 (Veale Tract)

(California Water Code §50000 et seq.)

Location of office

Mailing address

<u>Telephone numbers</u> <u>FAX number</u> <u>Web page</u> <u>E-mail address</u> 235 E. Weber Avenue Stockton, CA 95202 PO Box 1461 Stockton, CA 95201-1461 (209) 465-5883 (209) 465-3956 https://reclamationdistrict.wixsite.com/rd2065 dantejr@pacbell.net

BOARD OF DIRECTORS

Three landowners or legal representatives of landowners elected at large for four-year terms

Meetings: Currently no fixed meeting schedule; meet on an as-needed basis

District Board Members

Coleman Foley Thomas E. Baldocchi, Sr. Thomas E. Baldocchi, Jr.

Began serving Expiration of term 1995 2025 1996 2027 2005 2025

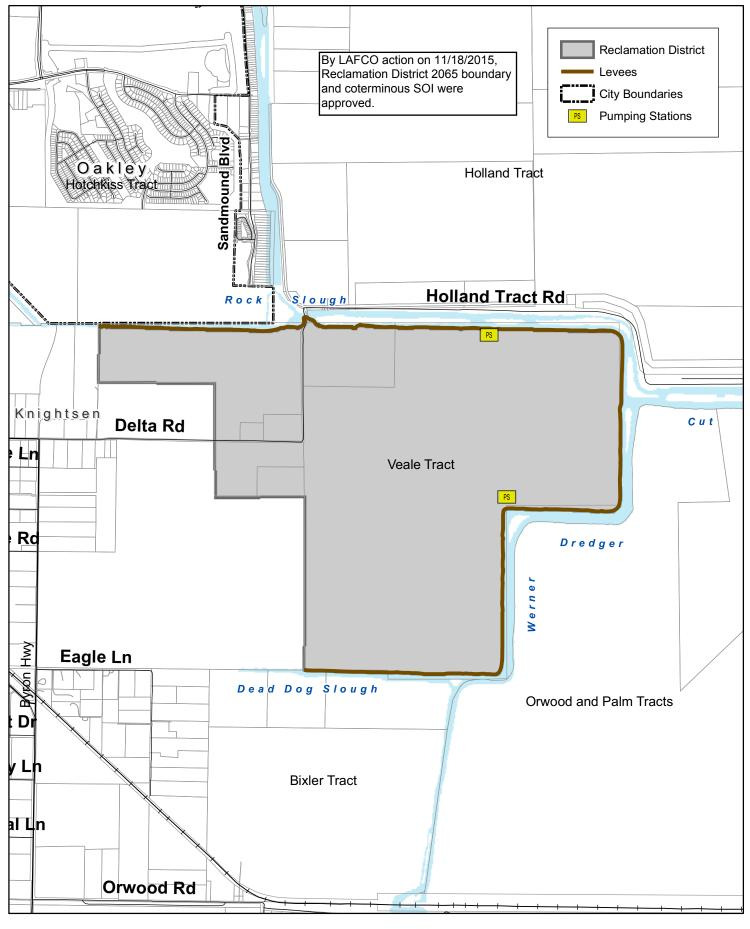
STAFF

Dante J. Nomellini, Jr.

General Manager Secretary and Counsel

Year Formed:	1923
<u>Area Served</u> :	Veale Tract
Population Served:	12 (CCC DCD)
<u>Size</u> :	Approximately $2.06 \pm$ square miles
Services provided:	Reclamation including levees, flood control and drainage

RD 2065 Boundary and Coterminous SOI



Map created 7/18/2009 by Contra Costa County Community Development, GIS Group 651 Pine Street, 4th Floor North Wing, Martinez, CA 94553-0095 37:59:48.455N 122:06:35.384W This map was created by the Contra Costa County Community Development Department with data from the Contra Costa County (51 Strogtam. Some ase data, primarity Cat Inthis, is derived from the CA State Board of Equalization's tax rate ase. While object to use the data the County assumes on responsibility for its accuracy assumes and the state of the Cation assumes on responsibility for its accuracy assumes that if the source is clied. Users of this map agree to read and accept the County of contra Costa disclaimer of fability for geographic information.

Miles
0 0.125 0.25 0.5



RECLAMATION DISTRICT 2090 (Quimby Island) (California Water Code §50300 et seq.)

Location/Mailing Address

<u>Telephone numbers</u> <u>FAX number</u> <u>Web page</u> 1346 Blue Oaks Blvd. Ste. 100 Roseville, CA 95678

916-648-1406 916-648-1665 https://www.calwaterfowl.org/reclamationdistrict-2090/

E-mail address

jmesserli@calwaterfowl.org

BOARD OF TRUSTEES

Three landowners or legal representatives of landowners elected at large for four-year terms

Meetings: Called on an as-needed basis

District Board Members

Robert Eddings, Secretary Jake Messerli, Chairman Lawrence J. Watty. Trustee Began serving October 2020 August 2019 August 2019 Expiration of term

October 2028 August 2027 August 2027

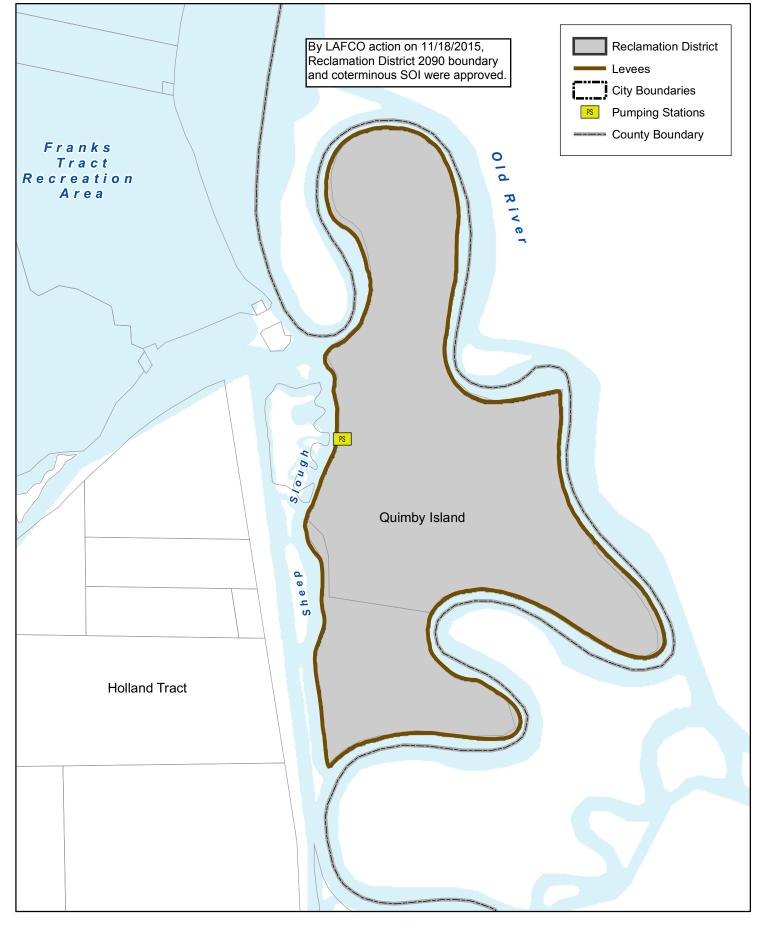
STAFF

Paul Phillips

Superintendent

Year Formed:	1918
Area Served:	Quimby Island
Population Served:	1 (CCC DCD)
<u>Size</u> :	$1.26 \pm$ sq. miles; 7.0 miles of levees
Services provided:	Improve and maintain levees; maintain and operate flood control system including pumps, canals and ditches

RD 2090 Boundary and Coterminous SOI



Map created 5/18/2009 by Contra Costa County Community Development, GIS Group 651 Pine Street, 4th Floor North Wing, Martinez, CA 94553-0095 37:59:48.455N 122:06:35.384W This map was created by the Contra Costa County Community Development Department with data from the Conta Costa County (SB Program. Some base data, primarly City Limits, is derived from the CA State Board of Equalization's tax rate "This map contains copyrighted information and may not be altered. It may be reproduced in its current state if the source is cited. Users of this map agnee to read and accept the County of Contra Costa disclamer of fability for geographic information.

0.125 0.25

0



0.5

RECLAMATION DISTRICT 2117 (Coney Island)

(California Water Code §50000 et seq.)

Location of office

Mailing address

<u>Telephone numbers</u> <u>FAX number</u> <u>Web page</u> <u>E-mail address</u> 235 East Weber Avenue Stockton CA 95202 PO Box 1461 Stockton CA 95201-1461 (209) 465-5883 (209) 465-3956

ngmplcs@pacbell.net

BOARD OF DIRECTORS

Three-member board elected at large by landowners for four-year terms. Board member must be a landowner or legal representative of a landowner within the District.

Meetings: As needed; on call

District Board Members	Began serving	Expiration of term
Joyce Speckman	1983	2025
Sandra Speckman Kiefer	2017	2025
Kent L. Kiefer	2022	2025

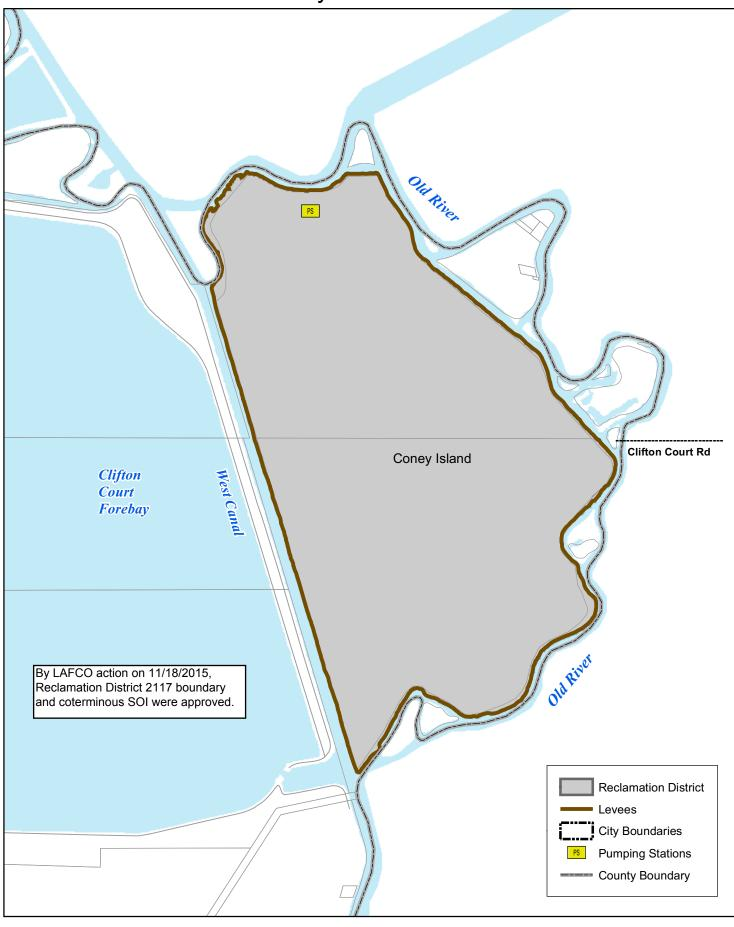
STAFF

Dante John Nomellini, Sr.

General Manager Secretary and Counsel

Year Formed:	1983
<u>Area Served</u> :	Coney Island
Population Served:	6 (CCC DCD)
<u>Size</u> :	Approximately $1.56 \pm$ square miles
Services provided:	Reclamation including levees, flood control and drainage

RD 2117 Boundary and Coterminous SOI



Map created 5/18/2009 by Contra Costa County Community Development, GIS Group 651 Pine Street, 4th Floor North Wing, Martinez, CA 94553-0095 37:59:48.455N 122:06:35.384W Inis map was created by the Contra Costa County Community Development Department with divide inform the Contra Costa County (52 Program, Some areas. While oblgated to use his data the County assumes no responsibility for its accuracy This map contains covyrighted information and may not be altered. It may be reproduced it its current state if the source is cited. Users of this map agree to read and accept the County of Contra Costa disclaimer of lability for geographic information.





Miles

0.5

RECLAMATION DISTRICT 2122 (Winter Island) (California Water Code §50300 et seq. by LAFCO)

Location of office	3500 Industrial Blvd., West Sacramento, CA 95691
Mailing address	c/o Butterfield & Co. CPAs/Attn: Perla Tzintzun-Garibay
	PO Box 2382, Stockton, CA 94201-2382
<u>Telephone numbers</u>	(916) 202-9245
<u>E-mail address</u>	Katherine.wadsworth@water.ca.gov

BOARD OF DIRECTORS

	Meetings:	Semiannually	
District Board Members		Began serving	Expiration of term
Katherine Wadsworth, President		2016	2025
Emma Mendonsa, Trustee		2021	2025
Shaun Rohrer, Trustee		2023	2027

STAFF

Jesse Barton

General Counsel and Secretary

Year Formed:	1982
Area Served:	Winter Island
Population Served:	0 (CCC DCD)
<u>Size</u> :	$0.69 \pm$ square miles
Types of services provided:	Levee maintenance/reconstruction; island water control

RD 2122 Boundary and Coterminous SOI



Map created 5/18/2009 by Contra County Community Development, GIS Group 651 Pine Street, 4th Floor North Wing, Martinez, CA 94553-0095 37:59:48.455N 122:06:35.384W This map was created by the Contra Costa County Community Devidence of the cost of the cos

0.125 0.25 0.5



RECLAMATION DISTRICT 2137

(California Water Code §50000 et seq.)

Location of office and mailing address

343 East Main Street, #715 Stockton CA 95202 (209) 943-5551

E-mail address

pamforbus@sbcglobal.net

BOARD OF TRUSTEES

Three landowners or legal representatives of landowners elected at large for four-year terms

Meetings: Every other month at 10:00 am

District Board Members

Emma Mendonsa, Trustee Kevin Romick, Chair Molly Ferrell, Trustee Expiration of term

2025 2027 2025

STAFF

Pamela Forbus Nathan Hershey District Sec/Attorney District Engineer

Year Formed:	2003
<u>Area Served</u> :	Dutch Slough
Population Served:	1 (CCC DCD)
<u>Size</u> :	786.24 \pm acres; 5.2 \pm miles of levees
Services provided:	Improve and maintain levees; maintain and operate flood control system including pumps, canals and ditches

RD 2137 Boundary and Coterminous SOI



Map created 8/03/2009 by Contra Costa County Community Development, GIS Group 651 Pine Street, 4th Floor North Wing, Martinez, CA 94553-0095 37:59:48.455N 122:06:35.384W This map uses created by the Contra Coste County Community Development Department with data from the Contra Coste County GIS Program. Some base data primatly GIV Limits, is develored from the CA State Board of Equalization's tax rate erass. While obligated to use the data the County assumes no responsibility for its accuracy. This map contrars outprighted information and may not be altered. It may be reprodued in its current state if the source is clied. Users of this map agrees to read and accept the County of Contra Costa disclastimer of lability for geographic information.

