# Section 14: Sanitary Districts



# BYRON SANITARY DISTRICT

(Sanitary District Act of 1923, Health and Safety Code §6400 et seq.)

<u>Location of office and mailing address</u> 7995 Bruns Road

Byron, CA 94514

<u>Telephone numbers</u> (925) 634-3613 <u>FAX number</u> (209) 835-2869

Web page

E-mail address <u>byronsanitarydistrict@bbid.org</u>

#### **BOARD OF DIRECTORS**

Five members elected at large for four-year terms

Meetings: Monthly on the 3rd Tuesday

<u>District Board Members</u>	Began serving	Expiration of term
Bobby Byer, Vice President	10/2021	11/2026
Danny Hamby, President	2005	11/2026
Patricia Bristow	02/2021	11/2024
Brian Neri	2012	11/2024
Michael Nisen	10/1988	11/2024

**STAFF** 

Edwin Pattison General Manager
Curtis Kidder Legal Counsel

# **INFORMATION**

Year Formed: 1948

Area Served: Byron community

<u>Population Served</u>: 800 per CCC Dept. of Conservation & Development

Registered Voters: 346 as of January 2023

Size: Approximately 0.53 square miles

Services provided: Sewage treatment, collection and disposal for Byron

Byron Sanitary District Boundary and SOI **Byron Hwy** County Urban Limit Line **Parcels Byron Sanitary District** Hoffman-Ln-Bixler-Rd Byron Sanitary District SOI Byer-Rd Hannum Dr Byron Tract Byron Solara Ct Coletas Way Holway Dr **Camino Diablo** Camino Diablo 1st St By LAFCO action on 6/11/2014, **BSD** boundary and SOI were approved This map or dataset was created by the Contra Costa County Department of Conservation and Development with data from the Contra Costa County GIS Program. Some base data, primarily City Limits, is derived from the CA State Board of Equalization's Feet Map created 06/23/2014

by Contra Costa County Department of Conservation and Development, GIS Group 30 Muir Road, Martinez, CA 94553 37:59:41.791N 122:07:03.756W

tax rate areas. While obligated to use this data the County assumes no responsibility for its accuracy. This map contains copyrighted information and may not be altered. It may be reproduced in its current state if the source is cited. Users of this map agree to read and accept the County of Contra Costa disclaimer of liability for geographic information.





# CENTRAL CONTRA COSTA SANITARY DISTRICT

(Sanitary District Act of 1923, Health and Safety Code §6400 et seq.)

Location of office and mailing address5019 Imhoff PlaceMartinez, CA 94553Telephone numbers(925) 228-9500FAX number(925) 676-7211Web pagewww.centralsan.orgE-mail addresskyoung@centralsan.org

#### **BOARD OF DIRECTORS**

Five members elected by District

Meetings: 1<sup>st</sup> and 3<sup>rd</sup> Thursdays of each month at 2:30 p.m.

District Board Members	Began serving	Expiration of term
Barbara Hockett, President	2020	2024
Mariah Lauritzen, Pres Pro Tem	2020	2024
Michael R. McGill, Div 2	2006	2026
Tad Pilecki	2012	2024
Vacant, Div 3		2026

#### **STAFF**

Roger S. Bailey General Manager
Katie Young Secretary of the District
Kenton L. Alm Legal Counsel

# **INFORMATION**

Year Formed: 1946

Area Served: Central Contra Costa County

<u>Population Served:</u> 365,218 per CCC Dept. of Conservation & Development

Registered Voters: 247,301 as of January 2023

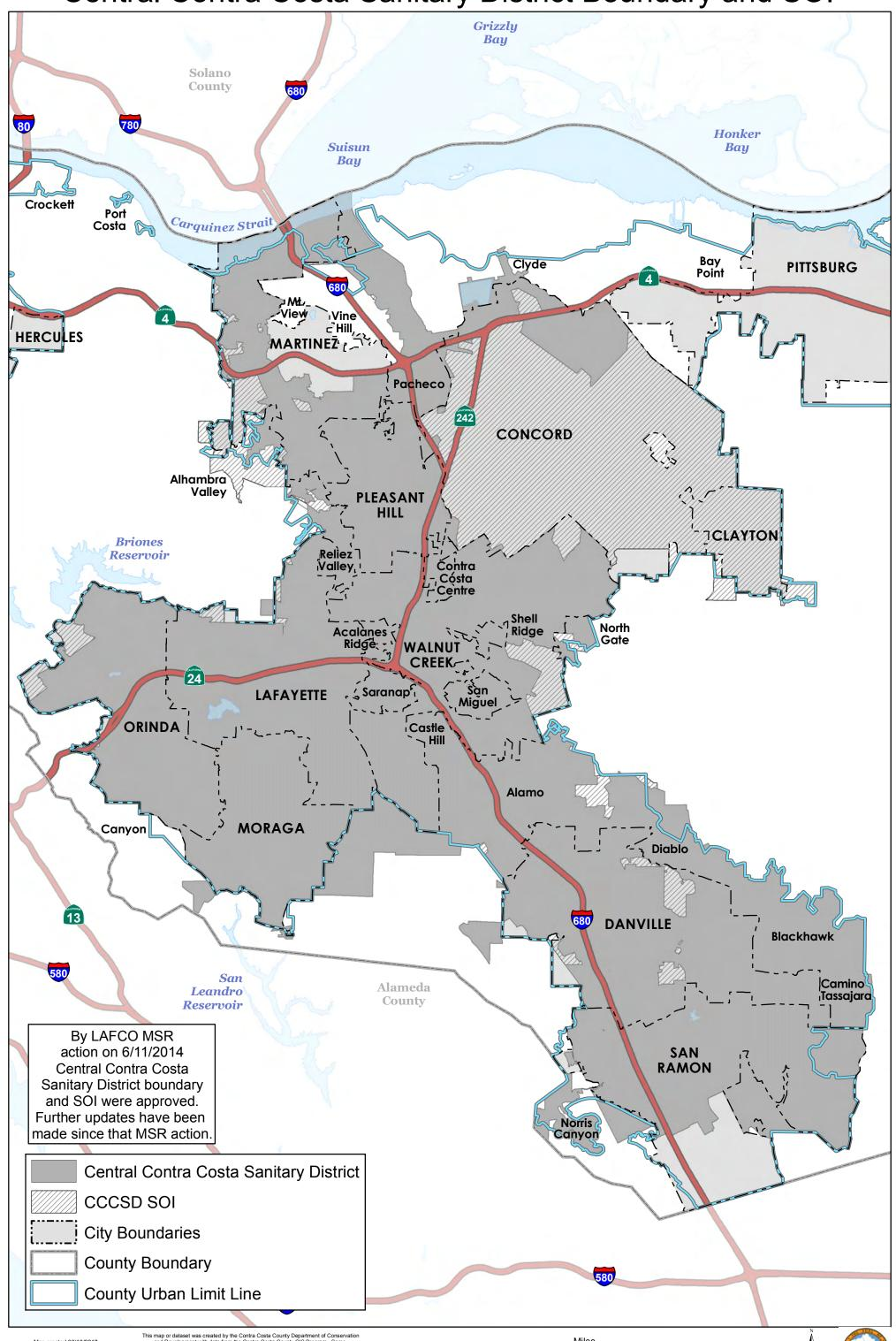
Size: 144 square miles

<u>Services provided</u>: Wastewater collection and treatment, recycled water for

landscape use, pollution prevention, permanent household

hazardous waste collection facility

# Central Contra Costa Sanitary District Boundary and SOI





# County Sanitation District

# COUNTY SANITATION DISTRICT 6 (Martinez Area, Alhambra Valley)

(County Sanitation District Act, Health & Safety Code)

<u>Location of office and mailing address</u>

City of Martinez

525 Henrietta Street

Martinez CA 94553

<u>Telephone numbers</u> (925) 372-3500 <u>FAX number</u> (925) 229-5012

Web pagewww.cityofmartinez.orgE-mail addresscityclerk@cityofmartinez.org

#### **BOARD OF DIRECTORS**

The City of Martinez City Council is the governing board

Meetings: 1<sup>st</sup> and 3<sup>rd</sup> Wednesdays 7:00 PM, City Council Chamber, 525 Henrietta Street

#### **STAFF**

Michael Chandler General Manager
Kat Galileo Deputy City Clerk
Terri Highsmith Legal Counsel

# **INFORMATION**

<u>Year formed</u>: 1992 as a County Sanitation District

Area Served: Stonehurst Subdivision

<u>Population Served</u>: 5,778

Registered Voters: 107 as of January 2023


Size: Approximately 0.36 square miles

<u>Services provided</u>: Sewage collection, treatment and disposal for Stonehurst

Subdivision, Alhambra Valley area

County Sanitation District No. 6 (Alhambra Valley) and Zero SOI By LAFCO action on 06/11/2014, CSD No. 6 boundary and Zero SOI Summerhill Ln Jiew Ct were approved Stone Tone Valley Ct **MARTINEZ** Alhambra Valley Rd Stonehurst Dr Deer Creek Dr County Sanitation No. 6 Alhambra Cross Creek D Valley ! City Boundaries Alhambra Valley Rd **Parcels** Alhambra Creek Rd County Urban Limit Line

Map created 06/23/2014 by Contra Costa County Department of Conservation and Development, GIS Group 30 Muir Road, Martinez, CA 94553 37:59:41.791N 122:07:03.756W This map or dataset was created by the Contra Costa County Department of Conservation and Development with data from the Contra Costa County GIS Program. Some base data, primarily City Limits, is derived from the CA State Board of Equalization's tax rate areas. While obligated to use this data the County assumes no responsibility for its accuracy. This map contains copyrighted information and may not be altered. It may be reproduced in its current state if the source is cited. Users of this map agree to read and accept the County of Contra Costa disclaimer of liability for geographic information.





#### DELTA DIABLO

(a California Special District)
(County Sanitation District Act, Health and Safety Code §4700 et seq.)

<u>Location of office and mailing address</u> 2500 Pittsburg-Antioch Highway

Antioch CA 94509

Telephone numbers(925) 756-1900FAX number(925) 756-1961Web pagewww.deltadiablo.orgE-mail addresscecelian@deltadiablo.org

#### **BOARD OF DIRECTORS**

The Board consists of appointees of the City of Antioch and the City of Pittsburg and the County Supervisor, District 5 (Bay Point)

Meetings: 2<sup>nd</sup> Wednesday of each month, 4:30 PM

<u>District Board Members</u>	Began serving	Expiration of term
Federal D. Glover, Contra Costa County	1996	Undetermined
Juan Antonio Banales, City of Pittsburg	2017	Undetermined
Monica Wilson, City of Antioch	2021	Undetermined

# **STAFF**

Vince De Lange General Manager

Thanh Vo Engineering Services Director

Cecelia Nichols-Fritzler Office Manager/Secretary to the Board

Stephen Siptroth, Contra Costa County Counsel

Legal Counsel

#### **INFORMATION**

<u>Year Formed</u>: 1955 (originally County Sanitation District 7A)

Area Served: City of Antioch, City of Pittsburg, and unincorporated

community of Bay Point

<u>Population Served</u>: 201,000 per CCC Dept. of Conservation & Development

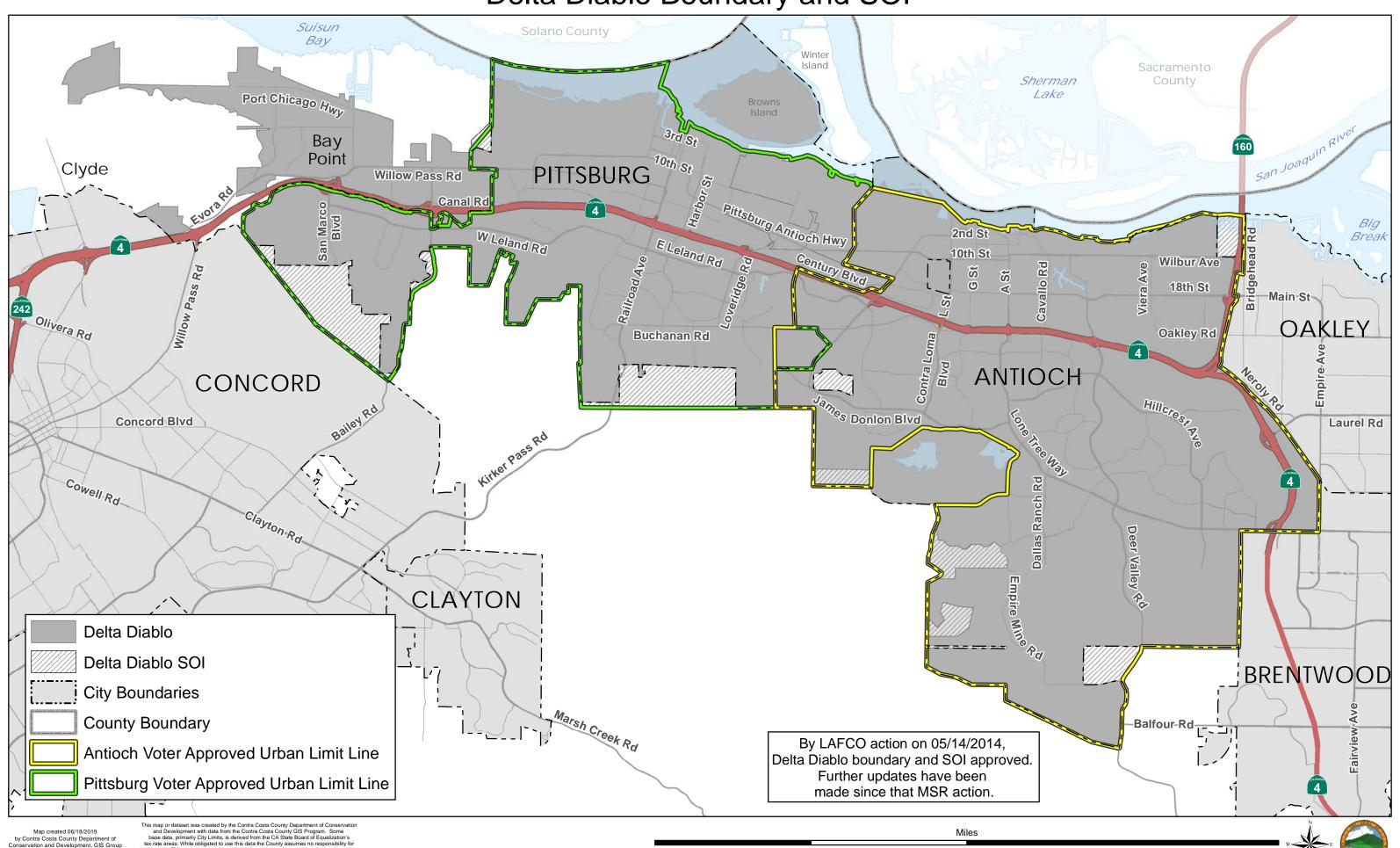
Size: 53.1± square miles

<u>Services provided</u>: Water resource recovery services including secondary

treatment of wastewater, recycled water production and distribution, pollution prevention, energy recovery, beneficial reuse of biosolids, street sweeping, and household hazardous

waste collection

# Delta Diablo Boundary and SOI



30 Muir Road, Martinez, CA 94553

This map or dataset was created by the Contra Costa County Department of Conservatio and Development with data from the Contra Costa County GIS Program. Some base data, primarily City Limits, is derived from the CA State Board of Equalization's tax rate areas. While obligated to use this data the County assumes no responsibility for ts accuracy. This map contains copyrighted information and may not be altered. It may b reproduced in its current state if the source is cited. Users of this map agree to read and accept the County of Contra Costa disclaimer of liability for geographic information.





# IRONHOUSE SANITARY DISTRICT

(Sanitary District Act of 1923, Health and Safety Code §6400 et seq.)

<u>Location of office</u> 450 Walnut Meadows Drive, Oakley

<u>Mailing address</u> PO Box 1105

Oakley CA 94561

<u>Telephone numbers</u> (925) 625-2279 <u>FAX number</u> (925) 625-0169

Web page www.ironhousesanitarydistrict.com

E-mail address goff@isd.us.com

ironhousesd@isd.us.com

#### **BOARD OF DIRECTORS**

Five members elected at large for four-year terms

Meetings: 3<sup>rd</sup> Tuesday of each month: 6:30 PM; 450 Walnut Meadows Drive, Oakley

District Board Members	Began serving	Expiration of term
Dawn Morrow	2016	2024
Chris Lauritzen, President	2004	2026
Susan Morgan, Vice President	2014	2026
Peter Zirkle	2016	2024
Angela Lowrey	2020	2024

# **STAFF**

Tyson Zimmerman General Manager

Cecilia Goff District Secretary/Office Administrator

Burke, Williams and Sorensen, LLP Legal Counsel

#### **INFORMATION**

Date of Formation: 1945

Area Served: City of Oakley and Bethel Island

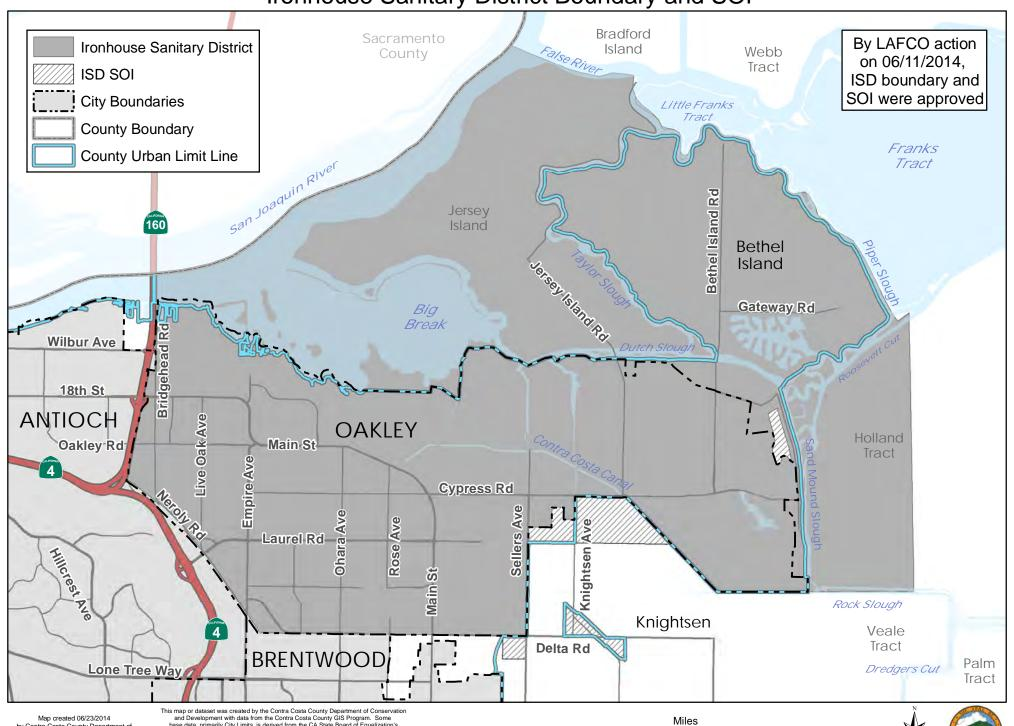
<u>Population Served</u>: 46,391 per CCC Dept. of Conservation & Development

Registered Voters: 28,260 as of January 2023

Size:  $36\pm$  square miles

<u>Services provided</u>: Collection, treatment and disposal of wastewater

Ironhouse Sanitary District Boundary and SOI



Map created 06/23/2014 by Contra Costa County Department of Conservation and Development, GIS Group 30 Muir Road, Martinez, CA 94553 37:59:41.791N 122:07:03.756W This map or dataset was created by the Contra Costa County Department of Conservation and Development with data from the Contra Costa County GIS Program. Some base data, primarily City Limits, is derived from the CA State Board of Equalization's tax rate areas. Withele obligated to use this data the County assumes no responsibility for its accuracy. This map contains copyrighted information and may not be altered. It may be reproduced in its current state if the source is cited. Users of this map agree to read and accept the County of Contra Costa disclaimer of liability for geographic information.





2

#### MT. VIEW SANITARY DISTRICT

(Sanitary District Act of 1923, Health and Safety Code §6400 et seq.)

<u>Location of office</u> 3800 Arthur Road, Martinez CA

<u>Mailing address</u>
<u>Telephone numbers</u>

Martinez CA 94553

(925) 228-5635 ext. 10

FAX number (925) 228-7585
Web page www.mvsd.org
E-mail address info@mvsd.org

#### **BOARD OF DIRECTORS**

Five members elected at large for four-year terms

Meetings: 2<sup>nd</sup> Thursday of each month

District Board Members	Began serving	Expiration of term
Brian A. Danley, President	2014	2024
Melody LaBella	2022	2026
David P. Maggi	2000	2024
Gregory T. Pica	1993	2026
Julie Halsne	2023	2024

# **STAFF**

Lilia Corona General Manager

Denise Gray CFO/Administrative Services Manager

J. Daniel Adams
District Legal Counsel
Deputy General Manager

Chris Elliott District Engineer

# **INFORMATION**

Year Formed: 1923

Area Served: A portion of the City of Martinez and the unincorporated area

adjacent to the City of Martinez

<u>Population Served</u>: 22,795 per CCC Dept. of Conservation & Development

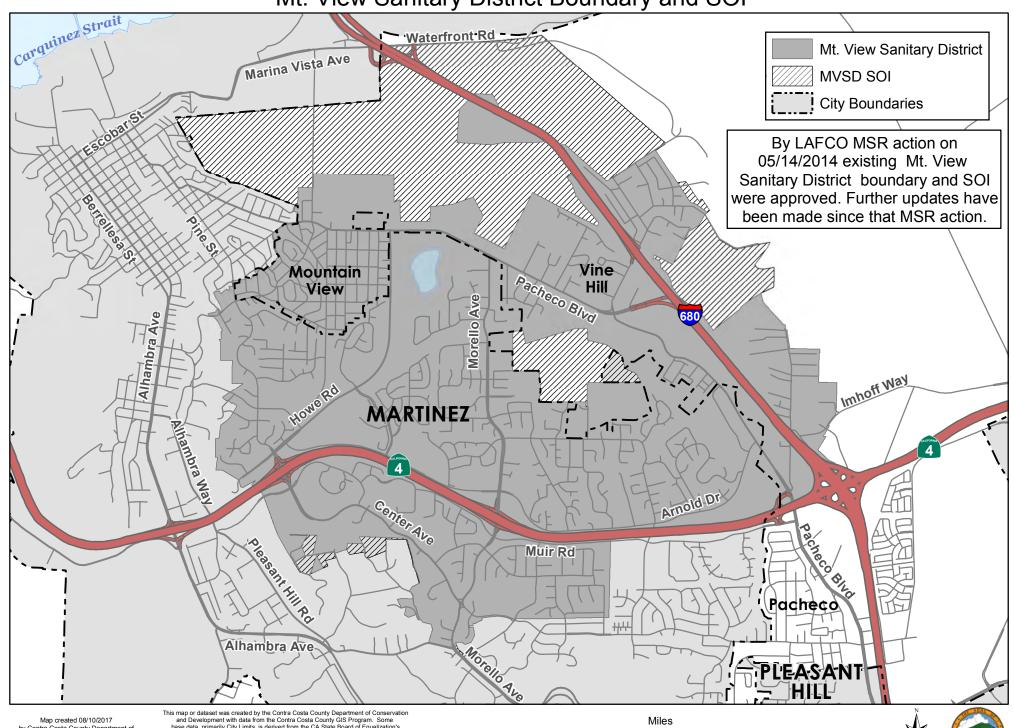
Registered Voters: 14,660 as of January 2023

Size: 4.71 square miles

<u>Services provided</u>: Collection, treatment and disposal of wastewater; solid waste

franchiser

Mt. View Sanitary District Boundary and SOI



0.5

by Contra Costa County Department of Conservation and Development, GIS Group 30 Muir Road, Martinez, CA 94553 37:59:41.791N 122:07:03.756W

and Development with data from the Contra Costa County GIS Program. Some base data, primarily City Limits, is derived from the CA State Board of Equalization's tax rate areas. While obligated to use this data the County assumes no responsibility for its accuracy. This map contains copyrighted information and may not be altered. It may be reproduced in its current state if the source is cited. Users of this map agree to read and accept the County of Contra Costa disclaimer of liability for geographic information.



# RODEO SANITARY DISTRICT

(Sanitary District Act of 1923, Health and Safety Code §6400 et seq.)

<u>Location of office and mailing address</u> 800 San Pablo Avenue

Rodeo CA 94572 (510) 799-2970 www.rodeosan.org bealls@rodeosan.org

E-mail address bealls@rodeos

# **BOARD OF DIRECTORS**

Five members elected at large for four-year terms

Meetings: 2<sup>nd</sup> Tuesday of each month, 6:00 p.m., 400 Parker Avenue, Rodeo

District Board Members	Began serving	Expiration of term
Connie Batchelder, President	2016	2024
Maureen Brennan	2018	2026
Janet Callaghan, Vice President	2013	2024
Richard Frakes, Secretary	2012	2024
Angela Noble	2016	2026

# **STAFF**

Steven S. Beall, P.E.	District Manager
Nancy Lefebvre	District Administrator
Martin de Los Angeles	Legal Counsel
Jeff Greer	Operations Manager

# **INFORMATION**

Year Formed: 1914

Telephone numbers

Web page

<u>Area Served</u>: Unincorporated communities of Rodeo and Tormey

<u>Population Served</u>: 9,453 per CCC Dept. of Conservation & Development

Registered Voters: 5,241 as of January 2023

<u>Size</u>: 1.65 square miles (approx. 25 miles sewer pipe)

<u>Services provided</u>: Wastewater collection, treatment and disposal; contracts solid


waste collection to Richmond Sanitary Service (Rodeo only)

Rodeo Sanitary District Boundary and SOI By LAFCO action on 05/14/2014, Carquinez Strait Rodeo Sanitary District existing boundary and SOI were approved. Crockett San-Pablo Ave San Pablo Cummings-Skwy Bay Parker Ave Parker Av 80 Rodeo **HERCULES** Rodeo Sanitary District **RSD SOI** Willow Ave Bayberry Ave

Map created 06/25/2014 by Contra Costa County Department of Conservation and Development, GIS Group 30 Muir Road, Martinez, CA 94553 37:59:41.791N 122:07:03.756W

San Pablo Ave

This map or dataset was created by the Contra Costa County Department of Conservation and Development with data from the Contra Costa County GIS Program. Some base data, primarily City Limits, is derived from the CA State Board of Equalization's tax rate areas. While obligated to use this data the County assumes no responsibility for its accuracy. This map contains copyrighted information and may not be altered. It may be reproduced in its current state if the source is cited. Users of this map agree to read and accept the County of Contra Costa disclaimer of liability for geographic information.





City Boundaries

# STEGE SANITARY DISTRICT

(Health and Safety Code §2200 et seq.)

Location of office and mailing address	7500 Schmidt Lane
_	El Cerrito CA 94530
<u>Telephone numbers</u>	(510) 524-4667
FAX number	(510) 524-4697
Web page	www.stegesan.org
E-mail address	staff@stegesan.org

#### **BOARD OF DIRECTORS**

Five members elected at large for four-year terms

Meetings: Generally 2<sup>nd</sup> and 4<sup>th</sup> Thursdays of each month; 7:00 PM

District Board Members	Began serving	Expiration of term
Juliet Christian-Smith, President	2018	2026
Paul Gilbert-Snyder, Vice President	2011	2024
Dwight Merrill	1998	2026
Tessa Beach	2022	2026
Beatrice O'Keefe	1987	2024

# **STAFF**

Rex Delizo, P.E.	General Manager
Paul Soo	Senior Engineer
Kary Richardson	Administrative Supervisor
Kristopher Kokotaylo	Legal Counsel

# **INFORMATION**

Year Formed:	1913
--------------	------

Area Served: El Cerrito, Kensington, Richmond Annex

<u>Population Served</u>: 38,270 per CCC Dept. of Conservation & Development

Registered Voters: 25,317 as of January 2023

Size:  $5.65\pm$  square miles  $(150\pm$  miles of sewer pipes)

Services provided: Wastewater collection

Stege Sanitary District Boundary and Coterminous SOI San Pablo East Richmond Heights Reservoir St **Barrett Ave RICHMOND Cutting Blvd** Potrero Ave **EL CERRITO** RICHMOND MoeserLn Richmond Kensington Inner Harbor Route Stege Sanitary District Blvc By LAFCO action City Boundaries on 05/14/2014, SSD boundary **County Boundary BERKELEY** and coterminous SOI Alameda **ALBANY** 80 County Urban Limit Line County were approved This map or dataset was created by the Contra Costa County Department of Conservation Miles

Map created 06/25/2014 by Contra Costa County Department of Conservation and Development, GIS Group 30 Muir Road, Martinez, CA 94553 37:59:41.791N 122:07:03.756W This map or dataset was created by the Contra Costa County Department of Conservation and Development with data from the Contra Costa County GIS Program. Some base data, primarily City Limits, is derived from the CA State Board of Equalization's tax rate areas. While obligated to use this data the County assumes no responsibility for its accuracy. This map contains copyrighted information and may not be altered. It may be reproduced in its current state if the source is cited. Users of this map agree to read and accept the County of Contra Costa disclaimer of liability for geographic information.





# WEST COUNTY WASTEWATER DISTRICT

(Sanitary District Act of 1923, Health and Safety Code §6400 et seq.)

<u>Location of office and mailing address</u> 2910 Hilltop Drive

Richmond, CA 94806

<u>Telephone numbers</u> (510) 222-6700 <u>Web page</u> <u>www.wcwd.org</u>

E-mail address RJohnson@wcwd.org

#### **BOARD OF DIRECTORS**

Five members elected by Division for four-year terms

Meetings: 1<sup>st</sup> and 3<sup>rd</sup> Wednesdays of each month starting at 6:00 PM

<u>District Board Members</u>	Began serving	Expiration of term
Cheryl Sudduth, President, Div 5	2018	2026
David Alvarado, Vice President. Div 3	2016	2026
Arto Rinteela, Div 1	2022	2026
Annie M. King-Meredith, Div 2	2022	2024
Harry Wiener, Div 4	2016	2024

# **STAFF**

Andrew Clough	General Manager/CO
Aaron Winer	Director, Water Quality
Justin Lovell	Director, Admin Services
Michael Savannah	Director, Infrastructure/Plannii
Robyn Johnson	District Clerk/Secretary
Nicole Witt	General Counsel

#### **INFORMATION**

Year Formed: 1921

Area Served: Cities of San Pablo, Part of Richmond and Pinole, and

unincorporated areas of Contra Costa County

<u>Population Served</u>: 103,214 per CCC Dept. of Conservation & Development

Registered Voters: 51,278 as of January 2023

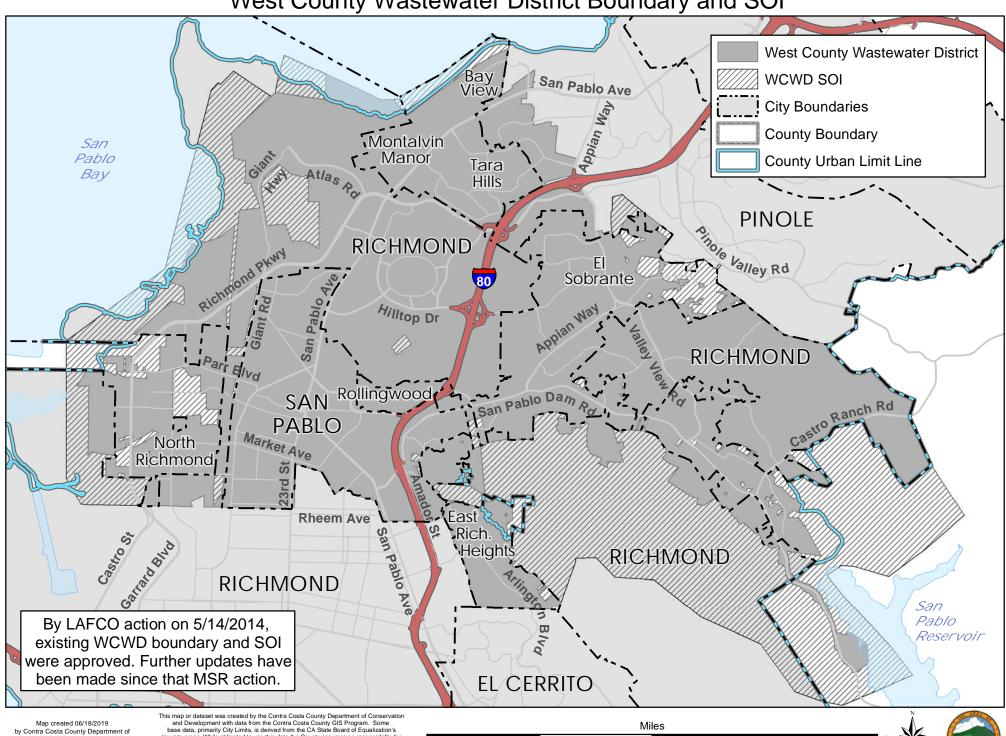
Size:  $16.9\pm$  square miles

<u>Services provided</u>: Sewage collection, treatment and disposal; joint powers

authority with City of Richmond Municipal Sanitary Sewer District to construct and maintain effluent and sludge disposal facilities; contract services to neighboring

communities

West County Wastewater District Boundary and SOI



Conservation and Development, GIS Group 30 Muir Road, Martinez, CA 94553 37:59:41.791N 122:07:03.756W

tax rate areas. While obligated to use this data the County assumes no responsibility for its accuracy. This map contains copyrighted information and may not be altered. It may be reproduced in its current state if the source is cited. Users of this map agree to read and accept the County of Contra Costa disclaimer of liability for geographic information



