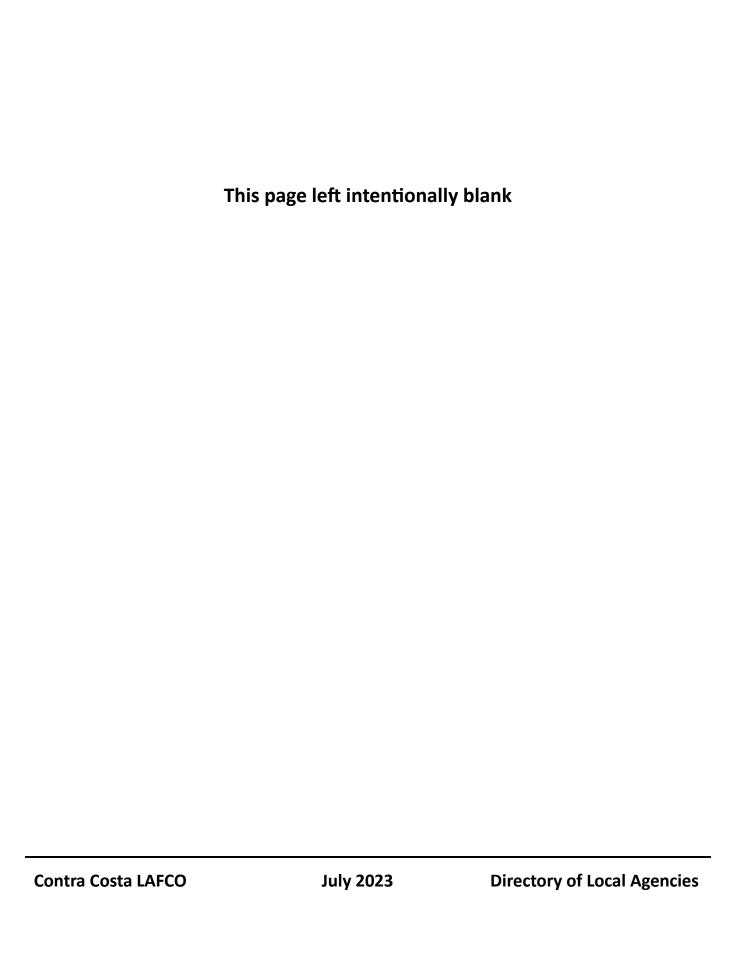
Section 3: Community Services Districts



CROCKETT COMMUNITY SERVICES DISTRICT

(Community Services District Law, Government Code §61000 et seq. & SB 135, Community Services District Law)

Location of office 850 Pomona Street, Crockett

Mailing address P.O. Box 578

Crockett, CA 94525

Telephone numbers (510) 787-2992 FAX number (510) 787-2459

Web page www.town.crockett.ca.us E-mail address manager@town.crockett.ca.us

BOARD OF DIRECTORS

Five members elected at large for four-year terms

Meetings: 4th Wednesday of each month at 7:00 p.m.

Crockett Community Center, 850 Pomona Avenue

<u>District Board Members</u>	Began serving	Expiration of term
Luigi Barassi. President	2016	12/2024
Jena Goodman, Vice President	2023	12/2026
John Mackenzie	2011	12/2026
Kent Peterson	2016	12/2024
Nick Spinner	2023	12/2026

STAFF

Gaunt Murdock General Manager/District Engineer James Barnhill Sanitary Department Manager Susan Witschi Assistant District Secretary Recreation Department Manager Ron Wilson Richard Pio-Roda

Legal Counsel

INFORMATION

2006 Year Formed:

Area Served: Crockett and Port Costa

3,432 per CCC Dept. of Conservation & Development Population Served:

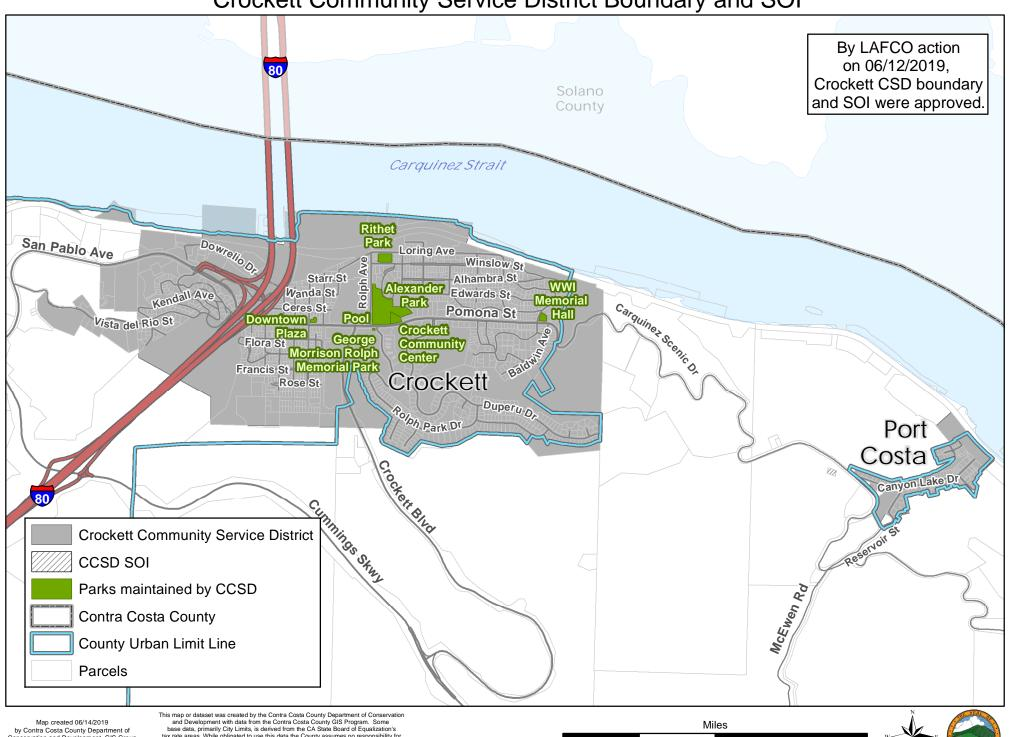
Registered Voters: 2,532 as of January 2023

1.08 square miles Size:

Services provided: Recreation; sewage collection, treatment and disposal;

lighting; landscaping

Crockett Community Service District Boundary and SOI



0.25

0.5

Conservation and Development, GIS Group 30 Muir Road, Martinez, CA 94553 37:59:41.791N 122:07:03.756W

tax rate areas. While obligated to use this data the County assumes no responsibility for its accuracy. This map contains copyrighted information and may not be altered. It may be reproduced in its current state if the source is cited. Users of this map agree to read and accept the County of Contra Costa disclaimer of liability for geographic information.



DIABLO COMMUNITY SERVICES DISTRICT

(Community Services District Law, Government Code §61000 et seq. & SB 135, Community Services District Law)

Location of officeDiablo, CA 94528Mailing addressP.O. Box 321Diablo, CA 94528Telephone numbers(925) 683-4956

FAX number

Web page www.diablocsd.org

E-mail address generalmanager@diablocsd.org

BOARD OF DIRECTORS

Five members elected at large for four-year terms

Meetings: 2nd Tuesday of the Month

<u>District Board Members</u>	Began serving	Expiration of term
Kathy Urbelis, President	2016	2024
Matthew Cox, Vice President	2020	2024
Greg Lorenz	2022	2026
Jerry Slavonia	2022	2026
Christine Chartier	2022	2026

STAFF

Kathy Torru	General Manager
Kathy Torru	Clerk of the Board
Christie Crowl	Legal Counsel

INFORMATION

Year Formed: 1969, as successor to Diablo Public Utility District

Area Served: Diablo is located north of Diablo Road, west of Mt. Diablo

Scenic, south of Mt. Diablo State Park, and west of Cameo

Acres.

Population Served: 1,158 per CCC Dept. of Conservation & Development

Registered Voters: 781 as of January 2023

Size: 1.17 square miles


<u>Services provided</u>: Police/security services and road, bridge and culvert

maintenance by contract, recreation, street lighting and

Municipal Advisory Council.

Diablo Community Services District and Coterminous SOI Emmons-Canyon-Dr By action on 6/12/2019, LAFCO reaffirmed the Diablo CSD boundary and coterminous SOI Virginia St Alamo Jay-L Jánis Ct Greg Ct Jessica Ct edras Cir isa Ct White Gate Rd Cackland Dr Via Diablo Fallbrook Dr Hope Ln Sulla Cima Co Pulido Ct Verde Mesa D Caballo Rancosos Diablo ElNido Club House Ry ydesdale Dr. Casa Nuestia Diablo Rd Diablo CSD Blackhawk Trails maintained by DCSD DANVILLE Diablo City Boundaries **Parcels** County Urban Limit Line Feet

Map created 01/11/2021 by Contra Costa County Department of Conservation and Development, GIS Group 30 Muir Road, Martinez, CA 94553 37:59:41.791N 122:07:03.756W This map or dataset was created by the Contra Costa County Department of Conservation and Development with data from the Contra Costa County GIS Program. Some base data, primarily City Limits, is derived from the CA State Board of Equalization's tax rate areas. While obligated to use this data the County assumes no responsibility for its accuracy. This map contains copyrighted information and may not be altered. It may be reproduced in its current state if the source is cited. Users of this map agree to read and accept the County of Contra Costa disclaimer of liability for geographic information.





TOWN OF DISCOVERY BAY COMMUNITY SERVICES DISTRICT

(Community Services District Law, Government Code §61000 et seq. & SB 135, Community Services District Law)

<u>Location of office and mailing address</u> 1800 Willow Lake Road

Discovery Bay, CA 94505

Telephone numbers(925) 634-1131FAX number(925) 513-2705Web pagewww.todb.ca.gov

E-mail address dbreitstein@todb.ca.gov

BOARD OF DIRECTORS

Five members elected at large for four-year terms

Meetings: 1st and 3rd Wednesdays at 7:00PM, Discovery Bay Community Center, 1601

Discovery Bay Blvd., Discovery Bay

District Board Members	Began serving	Expiration of term
Kevin Graves	2009	12/2026
Bryon Gutow	2018	12/2026
Ashley Porter, President	2020	12/2026
Michael Callahan, Vice President	2020	12/2024
Carolyn Graham	2020	12/2024

STAFF

Dina Breitstein	General Manager/
	District Secretary
Allan Cantando	Asst General Manager
Andy Pinasco	Legal Counsel

INFORMATION

Year Formed: 1998

Area Served: Discovery Bay

<u>Population Served</u>: 15,284 per CCC Dept. of Conservation & Development

Registered Voters: 10,260 as of January 2023

Size: 4.76 square miles

<u>Services provided</u>: Water supply; sewage collection, treatment and disposal; levee

maintenance; parks and recreation, lighting, landscaping,

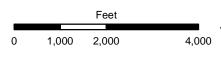
maintenance, advisory function (advisory council)

Town of Discovery Bay CSD Boundary and SOI Town of Discovery Bay CSD Learning-Ln Town of Discovery Bay CSD SOI Parks maintained by ToDBCSD N Lake, County Urban Limit Line **Balfour Rd** Fallman Blvd Orwood Tract S Lakefront Loc Discovery Indian Slough Bay Discovery Pt Cornell Park Beaver Ln Point of Timber Rd Newberry Ln Cabrillo P Newpo-Drakes Dr Park Slifer Dr Riverlake Marlin Dr Newport Center Sand Point Rd Harbor Dr Marina Rd Willow Lake Rd Lighthouse Pl Fertado Beacon, Pl 面 seal Way Bay Marsh Creek Rd Rd scovery Clubhouse O restwick Dr er Roberta BixL Regatta Dr Clipper Dr 6 Wayfarer Cu

By LAFCO action on 06/12/2019, Town of Discovery Bay CSD boundary and SOI were approved. Subsequent SOI amendments have occurred.

Sailboat Dr

Byron Tract





Map created 01/11/2021 by Contra Costa County Department of Conservation and Development, GIS Group 30 Muir Road, Martinez, CA 94553 37:59:41.791N 122:07:03.756W

This map or dataset was created by the Contra Costa County Department of Conservation and Development with data from the Contra Costa County GIS Program. Some base data, primarily (City Limits, is derived from the CA State Board of Equalization's tax rate areas. While obligated to use this data the County assumes no responsibility for its accuracy. This map contains copyrighted information and may not be altered. It may be reproduced in its current state if the source is cited. Users of this map agree to read and accept the County of Contra Costa disclaimer of liability for geographic information.

DUBLIN-SAN RAMON SERVICES DISTRICT

(Community Services District Law, Government Code §61000 et seq. & SB 135, Community Services District Law)

<u>Location of office and mailing address</u> 7051 Dublin Boulevard

Dublin, CA 94568

Telephone number(925) 828-0515FAX number(925) 829-1180Web pagewww.dsrsd.comE-mail addresscontact@dsrsd.com

BOARD OF DIRECTORS

Five members elected by division for four-year terms

Meetings: 1st and 3rd Tuesday of each month; 6:00 PM

District Board Members	Began serving	Expiration of term
Georgean M. Vonheeder-Leopold, Pres (Div 4)	2009	2026
Ann Marie Johnson, Vice Pres (Div 2)	2018	2026
Richard M. Halket (Div 3)	2004	2024
Dinesh Govindarao (Div 1)	2023	2024
Arun Goel (Div 5)	2021	2024

STAFF

Dan McIntyre, P.E.	General Manager
Jan Lee	Asst General Manager
Nicole Genzale	District Secretary
Douglas E. Coty	General Counsel

INFORMATION

Year Formed: 1953

Area Served: Dublin, San Ramon, and Pleasanton

<u>Population Served:</u> 46,000 (Contra Costa County) per CCC Dept. of Conservation

& Development (pending population update)

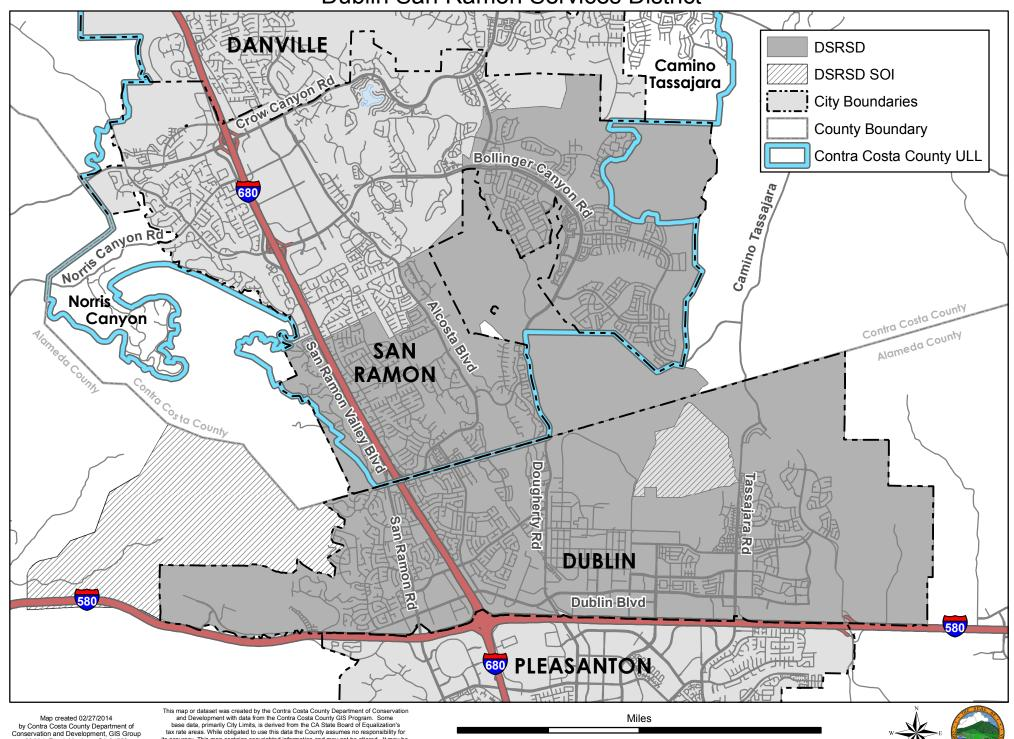
Registered Voters: 27,220 (Contra Costa County only) January 2023

Size: Approximately 26.92 square miles

<u>Services provided:</u> Water supply; water recycling; sewer collection, treatment and

disposal

Dublin San Ramon Services District



30 Muir Road, Martinez, CA 94553 37:59:41.791N 122:07:03.756W

tax rate areas. While obligated to use this data the County assumes no responsibility for its accuracy. This map contains copyrighted information and may not be altered. It may be reproduced in its current state if the source is cited. Users of this map agree to read and accept the County of Contra Costa disclaimer of liability for geographic information.

2





KENSINGTON POLICE PROTECTION AND COMMUNITY SERVICES DISTRICT

(Community Services District Law, Government Code §61000 et seq. & SB 135, Community Services District Law)

Temporary Office Location10940 San Pablo Avenue
El Cerrito, CA 94530Telephone numbers(510) 526-4141FAX number(510) 526-1028Web pagewww.kppcsd.orgE-mail addressllewis@kppcsd.org

BOARD OF DIRECTORS

Five members elected at large for four-year terms

Meetings: Monthly on the second Thursday

District Board Members	Began serving	Expiration of term
Alexandra Aquino-Fike, President	12/2022	12.2026
Sarah Gough, Vice-President	12/2022	12/2026
Sylvia Hacaj	12/2016	12/2024
Vacant	12/2022	12/2026
Cassandra Duggan	12/2022	12/2026

STAFF

David Aranda Interim General Manager

Michael Gancasz Chief of Police

Lynelle Lewis District Clerk of the Board

Lisa Mundis Finance Director
Ann Danforth Legal Counsel

INFORMATION

<u>Year Formed</u>: 1946/1952

Area Served: All of Kensington

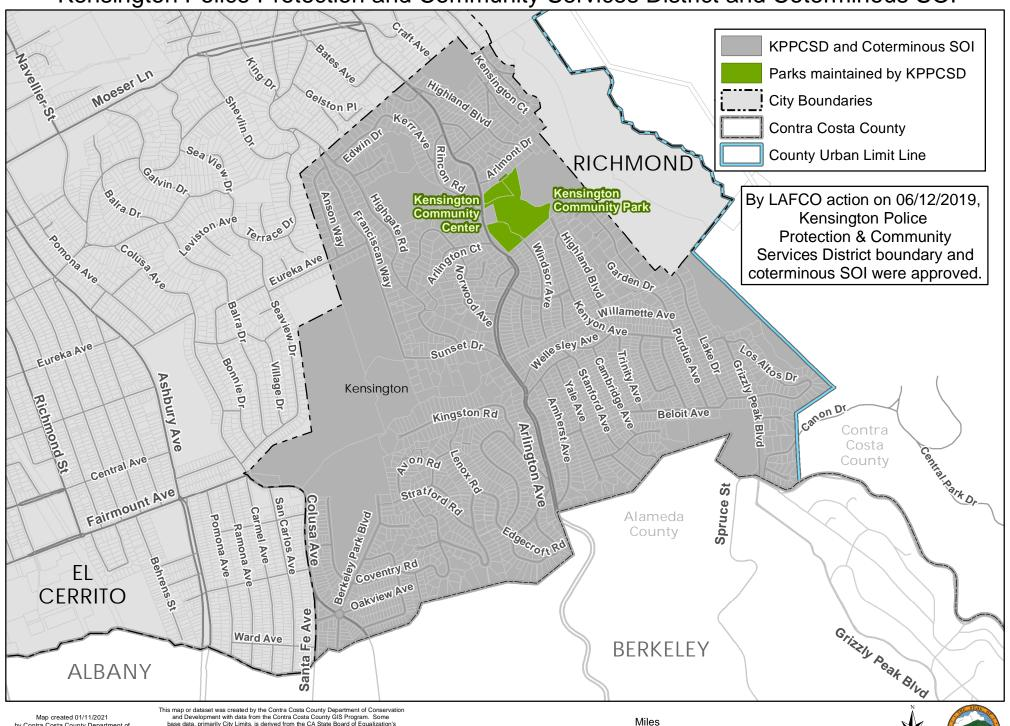
Population Served: 5,428 per CCC Dept. of Conservation & Development

Registered Voters: 4,295 as of January 2023

Size: 0.97 square miles

Services provided: Local law enforcement; parks and recreation; solid waste collection

Kensington Police Protection and Community Services District and Coterminous SOI



0.25

0.5

Map created 01/11/2021 by Contra Costa County Department of Conservation and Development, GIS Group 30 Muir Road, Martinez, CA 94553 37:59:41.791N 122:07:03.756W This map or dataset was created by the Contra Costa County Department of Conservation and Development with data from the Contra Costa County GIS Program. Some base data, primarily City Limits, is derived from the CA State Board of Equalization's tax rate areas. While obligated to use this data the County assumes no responsibility for its accuracy. This map contains copyrighted information and may not be altered. It may be reproduced in its current state if the source is cited. Users of this map agree to read and accept the County of Contra Costa disclaimer of liability for geographic information.

