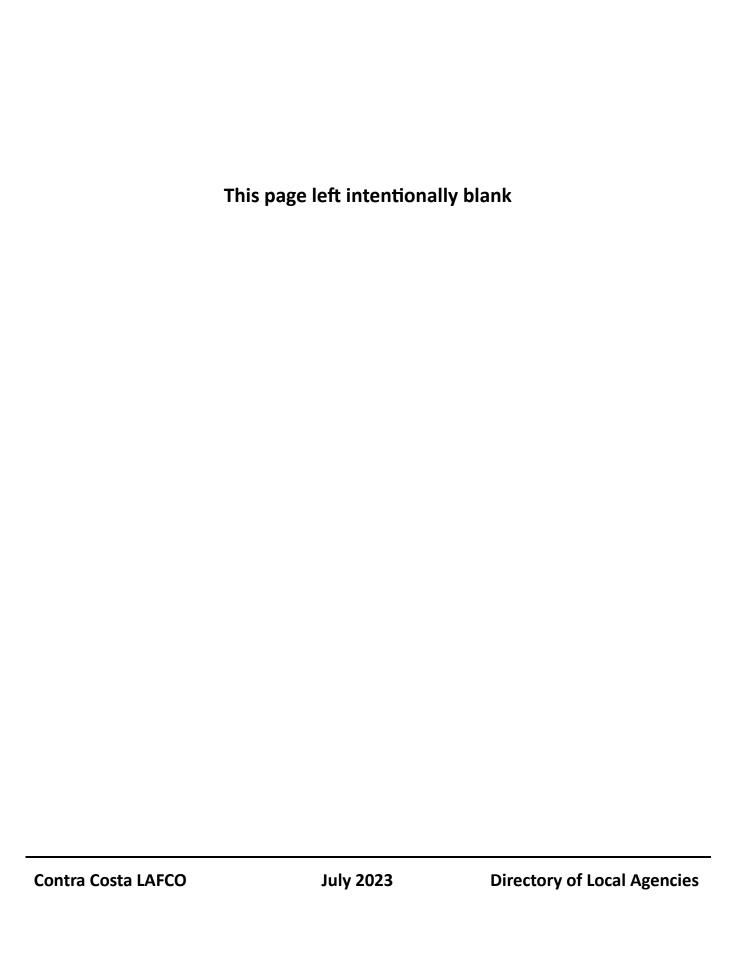
Section 15: Water Districts



County Water District

CASTLE ROCK COUNTY WATER DISTRICT

(County Water District Law, Water Code §30000 et seq.)

<u>Location of office and mailing address</u>
PO Box 30792

Walnut Creek, CA 94598

Telephone numbers(925) 980-5477Web pagewww.crcwd.orgE-mail addressinfo@crcwd.org

BOARD OF DIRECTORS

Five members elected at large for four-year terms

Meetings: As needed

<u>District Board Members</u> <u>Began serving</u> <u>Expiration of term</u>

Joseph AtturioDecember 2026Jerome DermonDecember 2024Benjamin KronickDecember 2024Daniel MoylanDecember 2024Jonathan SchimmelDecember 2026

STAFF

None General Manager
None Secretary of the Board

None Legal Counsel

INFORMATION

Year Formed: Formed March 17, 1955

Area Served: Walnut Creek

<u>Population Served</u>: 187 per CCC Dept. of Conservation & Development

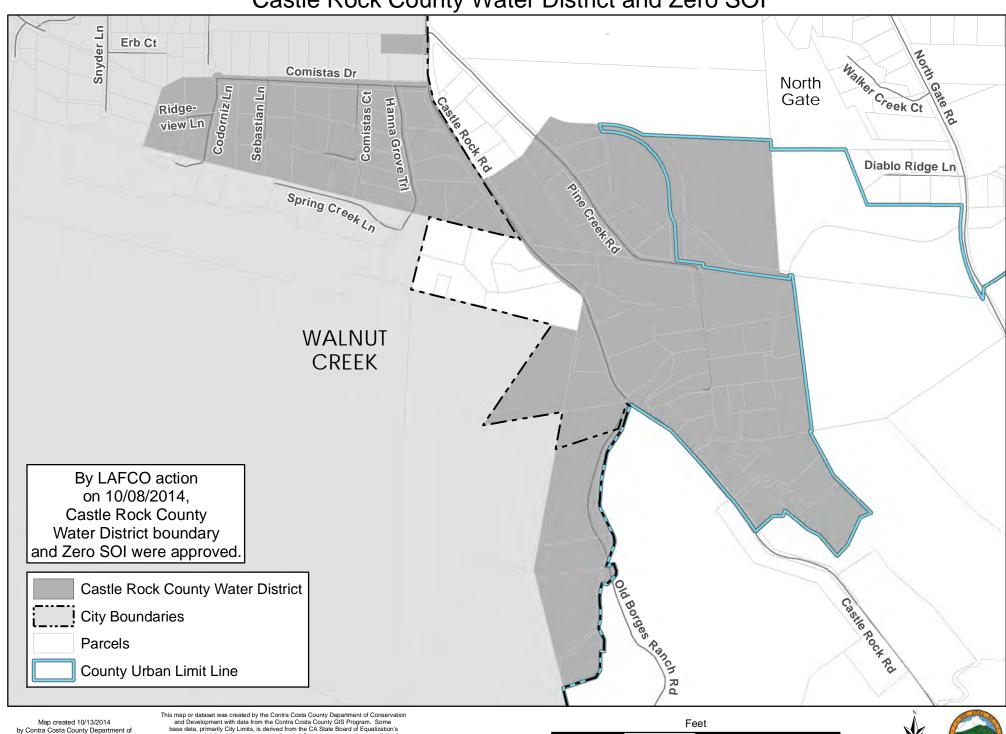
Registered Voters: 183 as of January 2023

Size: 0.24 square miles

Services provided: Untreated water to rural residential area for domestic use,

landscape irrigation, and commercial horse stables

Castle Rock County Water District and Zero SOI



Map created 10/13/2014 by Contra Costa County Department of Conservation and Development, GIS Group 30 Muir Road, Martinez, CA 94553 37:59:41.791N 122:07:03.756W This map or dataset was created by the Contra Costa County Department of Conservation and Development with data from the Contra Costa County GIS Program. Some base data, primarily City Limits, is derived from the CA State Board of Equalization's rate areas. While obligated to use this data the County assumes no responsibility for its accuracy. This map contains copyrighted information and may not be altered. It may be reproduced in its current state if the source is cited. Users of this map agree to read and accept the County of Contra Costa disclaimer of liability for geographic information.



County Water District

CONTRA COSTA WATER DISTRICT

(County Water District Law, Water Code §30321 et seq.)

<u>Location of office</u> 1331 Concord Avenue, Concord

Mailing address PO Box H2O

Concord CA 94520

 Telephone numbers
 (925) 688-8000

 FAX number
 (925) 688-8197

 Web page
 www.ccwater.com

E-mail address vsepulveda@ccwater.com

BOARD OF DIRECTORS

Five members elected by division for four-year terms

Meetings: 1st and 3rd Wednesdays of each month at 6:30 p.m.

<u>District Board Members</u>		Began serving	Expiration of term
Ernesto A. Avila, President	Division 3	2016	2024
Antonio Martinez, Vice Pres	Division 4	2016	2024
Patt Young	Division 1	2022	2026
John A. Burgh	Division 2	2004	2026
Connstance Holdaway	Division 5	2014	2024

STAFF

Rachel Murphy, P.E.	General Manager
Veronica Sepulveda	District Secretary
Douglas E. Coty (Bartkiewicz, Kronick & Shanahan)	Legal Counsel

INFORMATION

Year Formed: 1936

Area Served: Retail treated water services: Clayton, Clyde, Concord, Pacheco,

Port Costa, and parts of Martinez, Pleasant Hill, and Walnut Creek; Wholesale treated water services: Antioch, Golden State Water Company in Bay Point, Diablo Water District in Oakley, and Brentwood; Untreated water services: Antioch, Martinez, Pittsburg, Golden State Water Company in Bay Point,

industrial and irrigation customers

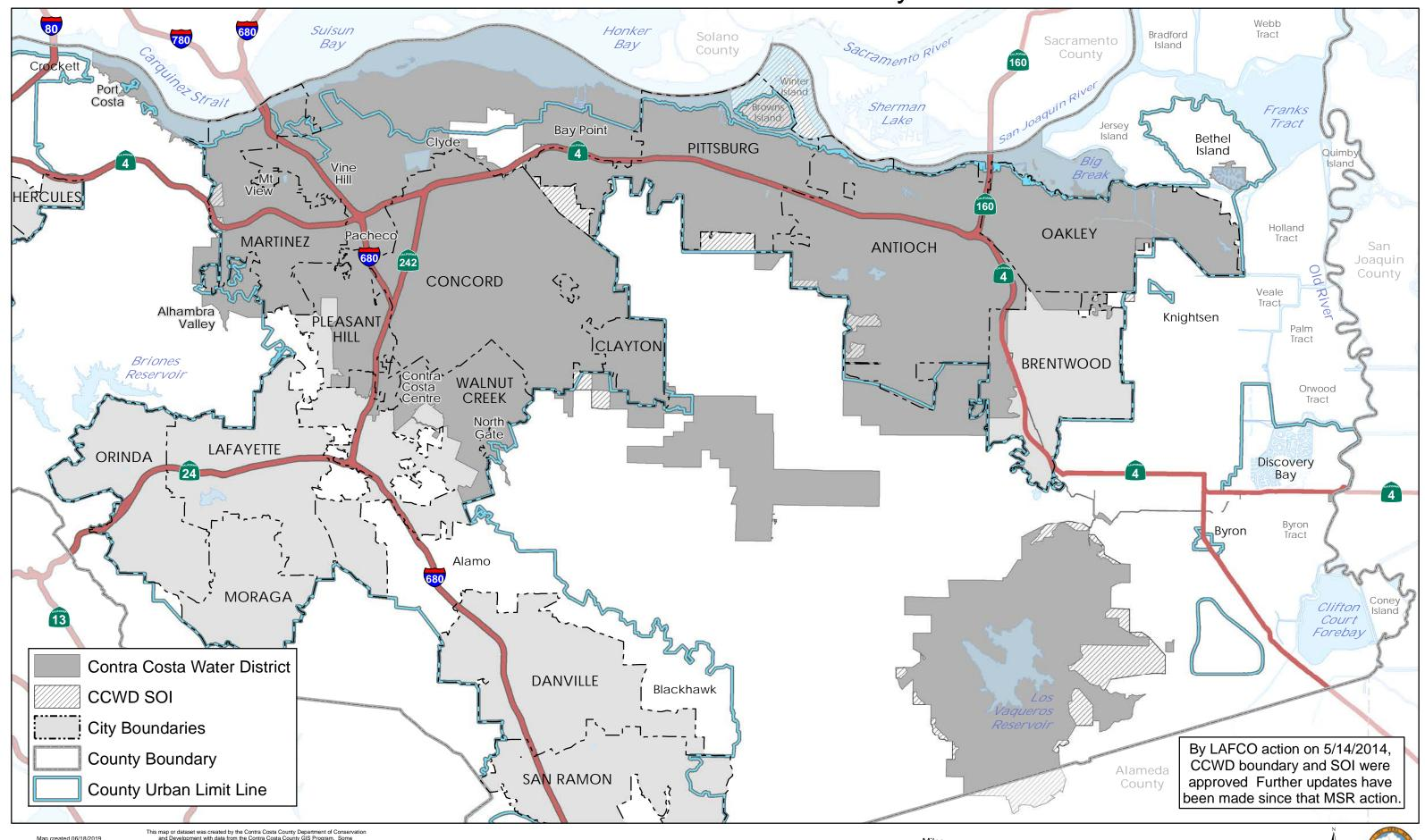
<u>Population Served</u>: 505,000 per CCC Dept. of Conservation & Development

Registered Voters: 299,389 as of January 2023

Size: Approximately 219 square miles

<u>Services provided</u>: Water supply, treatment and distribution

Contra Costa Water District Boundary and SOI





County Water District

DIABLO WATER DISTRICT

(County Water District Law, Water Code §30000 et seq.)

<u>Location of office</u> 87 Carol Lane, Oakley

Mailing address PO Box 127

Oakley, CA 94561-0127

Telephone numbers(925) 625-3798FAX number(925) 625-0814Web pagewww.diablowater.org

E-mail address dmuelrath@diablowater.org

BOARD OF DIRECTORS

Five members elected at large for four-year terms

Meetings: Monthly on the 4th Wednesday at 6:30 p.m.

Began serving	Expiration of term
2020	2024
2020	2026
2018	2026
2022	2026
2020	2024
	2020 2020 2018 2022

STAFF

Dan MuelrathGeneral ManagerKait KnightPIO/Board SecretaryJeffrey PolisnerLegal Counsel

INFORMATION

Year Formed: Incorporated May 7, 1953

Area Served: Oakley, downtown Knightsen, parts of Bethel Island

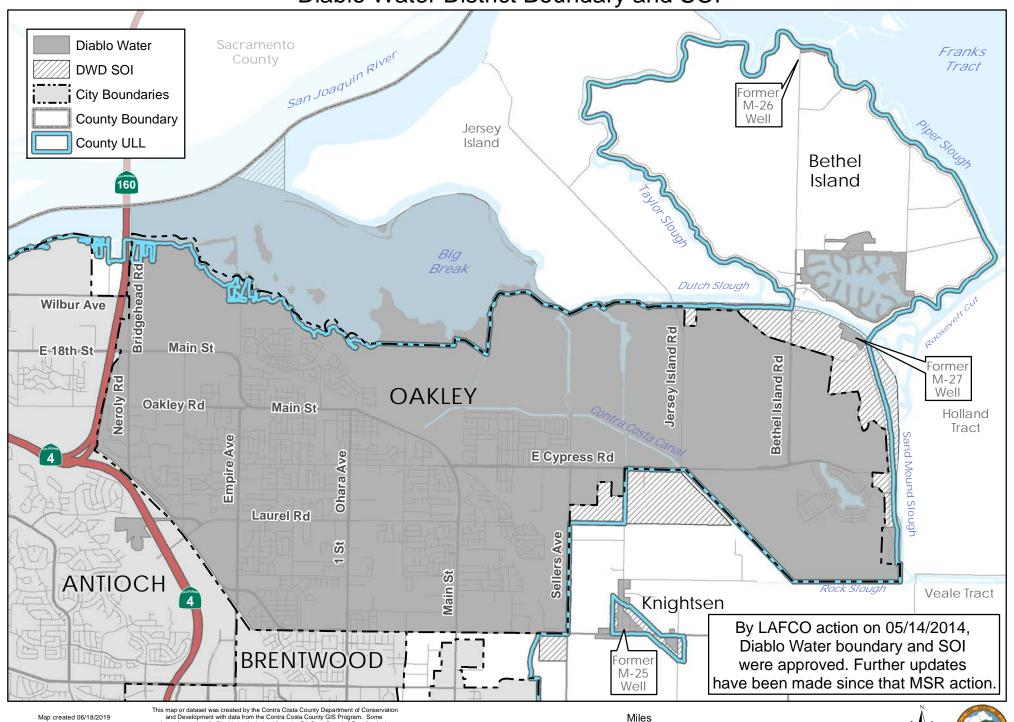
<u>Population Served</u>: 44,630 per CCC Dept. of Conservation & Development

Registered Voters: 26,926 as of January 2023

Size: Approximately 20.27 square miles

Services provided: Retail water supply

Diablo Water District Boundary and SOI



Map created 06/18/2019 by Contra Costa County Department of Conservation and Development, GIS Group 30 Muir Road, Martinez, CA 94553 37:59:41.791N 122:07:03.756W This map or dataset was created by the Contra Costa County Department of Conservation and Development with data from the Contra Costa County GIS Program. Some base data, primarily City Limits, is derived from the CA State Board of Equalization's tax rate areas. While obligated to use this data the County assumes no responsibility for its accuracy. This map contains copyrighted information and may not be altered. It may be reproduced in its current state if the source is cited. Users of this map agree to read and accept the County of Contra Costa disclaimer of liability for geographic information.



2

